

# **Brent Spence Bridge** Replacement/Rehabilitation Project







# **Environmental Site Assessment Screening - Western Hills Viaduct**

ODOT PID No. 75119 HAM-71/75-0.00/0.22 KYTC Project Item No. 6-17

May 2010























#### **EXECUTIVE SUMMARY**

This Environmental Site Assessment (ESA) Screening, prepared in accordance with the Ohio Department of Transportation's (ODOT) ESA Screening guidelines, was conducted in an effort to identify parcels or properties that warrant Phase I ESAs in the vicinity of the Western Hills Viaduct. The Western Hills Viaduct improvements are considered part of the larger Brent Spence Bridge Replacement / Rehabilitation Project (BSB), currently in Step 6 of the Ohio Department of Transportation's (ODOT) Project Development Process (PDP). Numerous resources were utilized in this effort including a review of historic mapping (Sanborn mapping and aerial images), a review of applicable environmental databases, and a site reconnaissance.

Various industrial sites were identified near the Western Hills Viaduct, however the industrial sites will not be impacted by the proposed alternatives. Numerous residential properties are in fact positioned in the direct path of the proposed alternatives for the Western Hills Viaduct. However, these properties do not represent an environmental concern and do not warrant further assessments.

The former Harrison Terminal, located at 1220 Harrison Avenue, is of particular interest as partial impacts are expected at this location. This facility is listed on multiple databases (RCRA-LQG, FINDS, DEER, OH LUST, OH SPILLS, OH Brownfields, FINDS), and the historic mapping review revealed land uses of concern (auto recycling, foundry). The structures on this property will not be impacted but a strip of right of way take is expected at the northern property boundary.

It should be noted that this site was identified as an adjacent property to Site 2 (Duke Energy Substation) in the Brent Spence Bridge Replacement/Rehabilitation Project Phase I ESA (April 2010). The Harrison Terminal site was only addressed as an adjacent property, and a full Phase I was not completed. However, a Phase II Assessment was recommended for this site in the April 2010 report based on the historic land use.

Due to the historic land use of this property, particularly the land use that occurred near the proposed alternatives interchange (foundry, auto recycling), a Phase I ESA is warranted.

## Environmental Site Assessment Screening – Western Hills Viaduct

#### **TABLE OF CONTENTS**

1.0	INTRODUCTION	1
2.0	HISTORICAL AERIAL IMAGES	1
3.0	SANBORN FIRE INSURANCE MAPS	2
4.0	REGULATORY DATABASE REVIEW	2
5.0	SITE INSPECTION	4
	CONCLUSIONS AND RECOMMENDATIONS	

#### **APPENDICES**

Appendix A – ESA Screening Checklist Form

Appendix B – Project Limits (Topographic Exhibit)

Appendix C – Aerial Exhibits

Appendix D – Regulatory Database Information

Appendix E – Photographic Journal

#### 1.0 INTRODUCTION

Environmental Site Assessment Screenings (ESA Screening) associated with interchange improvements to the Western Hills Viaduct in Cincinnati, Ohio were conducted. The Western Hills Viaduct improvements are considered part of the larger Brent Spence Bridge Replacement/Rehabilitation Project, currently in Step 6 of the Ohio Department of Transportation's (ODOT) Project Development Process. An ESA Screening was conducted in 2007 and the Brent Spence Bridge Replacement/Rehabilitation Project Phase I ESA was submitted for review in March and April 2010.

However, the Western Hills Viaduct area changed after the 2007 ESA Screening and Brent Spence Bridge Replacement/Rehabilitation Phase I ESA, thus creating the need for the specific Western Hills Viaduct ESA Screening. Two alternatives, C/D and E, are being considered to improve traffic flow and increase capacity around the Western Hills Viaduct. Both alternatives include a newly reconfigured Western Hills Viaduct interchange. Specific construction details (*i.e.*, earth disturbance, drainage features, etc) are not known at this time. ESA Screening Checklist forms are contained in Appendix A. The updated Western Hills Viaduct study area is shown in Appendix B. Aerial exhibits are contained in Appendix C.

The purpose of this ESA Screening is to identify suspect properties that require Phase I ESAs. Numerous secondary resources were utilized including historic Sanborn Fire Insurance mapping, current and historic aerial images, as well as state and federal environmental databases. Current alternative alignments and parcel boundaries were reviewed in conjunction with the secondary resources to identify properties or land uses that could represent an environmental concern and warrant Phase I ESAs.

#### 2.0 HISTORICAL AERIAL IMAGES

Historic and current aerial images were reviewed in an effort to identify potential environmental conditions. Environmental Data Resources (EDR) and the Ohio Department of Transportation Office of Aerial Engineering provided historic aerial images from the following years for review: 1950, 1964, 1981 and 2006. Aerial images prior to 1950 were not available from either resource.

The eastern portion of the Western Hills Viaduct area, near the Central Parkway / McMicken Avenue / McMillan Street intersection appears very similar today as it did in 1950 with residential structures dominating the landscape. Many of the same residential structures evident on the 1950 image are still present today. The remaining portions of the project area appear vastly different prior to the construction of the interstate system. Numerous unidentified structures, located in the vicinity of the current interstate system, are present on the 1950 mapping.

The early 1960s construction of the current interstate system forever changed the landscape with the demolition of entire city blocks and countless structures. Though many of the structures were replaced by the interstate system, several structures located outside of the interstate are still evident today.

The 1981 aerial images reveal many of the same structures and roadways present today.

The 2006 image appears virtually identical to today's land use with one obvious difference being the presence of a presumed junkyard located on the west side of South Buck Street. The presence of the junkyard on the parcel potentially represents an environmental condition that warrants a Phase I ESA.

In addition to the historic aerials reviewed, the Ohio Geological Survey's online oil and gas well locator was researched to identify oil and gas well locations in the project area. No wells are located within or near the project area.

## 3.0 SANBORN FIRE INSURANCE MAPS

Numerous Sanborn maps (1891, 1904, 1922, 1950, 1981) provided by Environmental Data Resources, Inc. were reviewed to better understand the historical land use of the Western Hills Viaduct area. Many of the Sanborn maps were projected onto current alternative mapping while some were better viewed via hard copy mapping.

In general, the eastern project area has historically been, and still is today, dominated by residential structures.

The west side of Spring Grove Avenue, just north of the current Western Hills Viaduct, historically contained a mixture of properties including machine shops (1950,1981), a filling station (1950) and numerous residential dwellings (1891, 1904, 1922). Though the historic land uses are of concern, none of the properties located along the west side of Spring Grove Avenue will be impacted.

The east side of Spring Grove Avenue, just north of the current Western Hills Viaduct, historically lacked the industrial land use present across Spring Grove. This area was predominantly occupied by residential structures (1891, 1904, 1922, 1950). An auto repair shop was previously located near the present day Spring Grove Sheet Metal facility. The Sanborn mapping did not reveal obvious land use concerns in this area.

The Sanborn mapping did reveal historical land uses of concern in the Harrison Terminal vicinity. A foundry (1891, 1904) and numerous auto repairs structures (1950, 1981) were evident on the historic mapping reviewed.

#### 4.0 REGULATORY DATABASE REVIEW

Environmental Data Resources, Inc. (EDR) was contacted to produce a review of applicable environmental databases. Numerous databases were researched, including those pursuant to the Ohio Department of Transportation (ODOT) ESA Screening Checklist guidelines. A copy of the Executive Summary of the EDR report is included in Appendix D.

Numerous facilities within ¼ mile of the Western Hills Viaduct area were identified by the EDR report. Many of these facilities were addressed in the Brent Spence Bridge Replacement/Rehabilitation Phase I ESA and are not further discussed in this supplemental ESA Screening. The following facilities identified by the EDR report are located within ¼ mile of the project corridor but are not expected to be impacted by the proposed interchange improvements:

- Chem Pack Inc Facility Index System (FINDS)
   2261 Spring Grove Ave
   Cincinnati, OH
- KAO Brands / Andrew Jergens Company Resource Conservation and Recovery Act Small Quantity Generator (RCRA-SQG) FINDS, Toxic Substance Control Act (TSCA), Toxic Chemical Release Inventory System (TRIS), Material Licensing Tracking System (MLTS), Ohio EPA Spills Database (OH SPILLS), Pesticide Enforcement Action Database (FTTS), Historic Pesticide Enforcement Action Database (HIST FTTS), Emergency Response Notification System (ERNS), Ohio Leaking Underground Storage Tank (OH LUST), Ohio Underground Storage Tank (OH UST) 2535 Spring Grove Ave Cincinnati, OH
- BP Oil Co Site 09138 RCRA Conditionally Exempt Small Quantity Generator (CESQG), FINDS
   2139 Spring Grove Avenue Cincinnati OH
- Designer Customs & Auto Shop RCRA-CESQG, FINDS 2147 Spring Grove Avenue Cincinnati, OH

The following facilities are located directly adjacent to the Western Hills Viaduct area but are not expected to be impacted by the proposed interchange improvements. No further action is recommended at this time regarding these sites.

- CSX RCRA-Non Generator (NonGen), FINDS 2261 Buck Street Cincinnati, OH
- CSX Intermodal RCRA-NonGen, ERNS, Hazardous Material Incident Report System (HMIRS), FTTS, HIST FTTS 2149 Western Avenue Cincinnati OH
- Unknown OH SPILLS 2230 Buck Street Cincinnati, OH

This OH SPILLS listing refers to an orphan underground storage tank reported in 2005. The physical address, 2230 Buck Street, places this underground storage tank in the vicinity of the Harrison Terminal property discussed below.

The following facilities will be partially impacted by the proposed interchange improvements.

- Reynolds Aluminum FINDS 2225 Buck Street Cincinnati, OH
- Harrison Terminal RCRA-Large Quantity Generator (LQG), FINDS, Division of Emergency Remedial Response (DERR), OH LUST, OH SPILLS, OH Brownfields
   1220 Harrison Avenue Cincinnati, OH

The Harrison Terminal and Reynolds Aluminum facilities are actually owned by one property owner, E & T Real Estate Holdings, and simply referred to as the "Harrison Terminal." The Reynolds facility, a company that recycled semi-trailers, semi-tractors, delivery trucks and vans, previously operated out of one of the smaller buildings on the parcel. The Reynolds facility is believed to have vacated the site in early 2009 after the purchase by E & T Real Estate Holdings.

The main Harrison Terminal structure was built in 1885 and was occupied by a variety of tenants including furniture manufacturing, bakery supply, trailer sales, advertising, music recording, and several transportation companies. A sheet metal company and a foundry also previously occupied a portion of the parcel. The main building is currently being renovated into residential apartments and commercial storefronts.

The inclusion of this site on the OH Brownfields database, in conjunction with the recent renovations, suggests that some level of environmental assessment has previously been completed for this site. However, efforts to obtain this information were not successful at the time of this report.

Though definitive construction details are not known at this time, the proposed interchange improvements are expected to impact this site with a minimal right of way strip take near the northwestern property boundary. The 2006 aerial image reveals numerous vehicles abandoned near the proposed alternative alignments. The former land use of this property, particularly the activities involved with the auto recycling, warrants a Phase I ESA.

## 5.0 SITE INSPECTION

A site reconnaissance of the Western Hills Viaduct area was conducted in an effort to identify potential environmental conditions and to verify the findings of the mapping review and database search. Individual structures were not entered and examined as the majority of the site reconnaissance was conducted from the existing right of way. A photographic journal is contained in Appendix E.

As evident on all historic mapping reviewed, the eastern portion of the Western Hills Viaduct area, near the Central Parkway / McMicken Avenue / McMillan Street intersection, is dominated by residential properties. One suspected underground storage tank location, Central Parkway Food Mart, was observed at 2310 Central Parkway. This site was previously addressed in the Brent Spence Bridge Replacement/Rehabilitation Project Phase I ESA (March and April 2010). One print shop, High Craft Printing was observed at 1120 Harrison Avenue, just outside of the Western Hills Viaduct area.

Numerous other sites addressed in the Brent Spence Bridge Replacement/ Rehabilitation Project Phase I ESA (March and April 2010) were also observed near the eastern project boundary along Harrison and Winchell avenues.

The current interstate system occupies the majority of the central portion of the Western Hills Viaduct area.

Numerous commercial and industrial properties were observed along Spring Grove Avenue, many of which were identified by the EDR report. None of the properties positioned on the west side of Spring Grove Avenue will be impacted by the proposed alternatives.

JD's Bar and Grill, a vacant parking lot, and Spring Grove Sheet Metal were observed along the east side of Spring Grove Avenue, just north of the Western Hills Viaduct. Spring Grove Sheet Metal appeared to be solely a fabrication facility, not manufacturing. Furthermore, the Sheet Metal facility is not expected to be impacted. However, JD's Bar and Grill and the parking lot are expected to be partially impacted with elevated structures over the parcels. Neither the vacant parking lot, nor JD's Bar and Grill, presented environmental concerns.

The Harrison Terminal property, located at 1220 Harrison Avenue, appeared to be vacant during the site reconnaissance. None of the numerous abandoned vehicles evident on the 2006 image were present during the site visit. A fence surrounding the perimeter of the property prevented full access. As a result, signs of contamination associated with the auto-recycling center were not observed.

The CSX facility was observed from the right of way but not examined further. The CSX property is listed on multiple databases (RCRA-NonGen, ERNS, HMIRS, FTTS, HIST FTTS, FINDS). Though listed on multiple databases, no impacts are expected on the CSX property. No further action is recommended at this time concerning the CSX property.

#### 6.0 CONCLUSIONS AND RECOMMENDATIONS

In general, the project area represented a mix of commercial, industrial, and residential land uses, just as can be expected in most inner city urban environments. Numerous facilities identified by the EDR report are located near the project area. However, the majority of the facilities are located on the west side of Spring Grove Avenue and do not represent an environmental condition for the proposed alternatives.

Major impacts are expected near the Central Parkway / McMicken Avenue / McMillan Street intersection. One suspected underground storage tank site, previously addressed in the Brent Spence Bridge Replacement/Rehabilitation Phase I ESA, is located at 2310 Central Parkway. Numerous residential properties are also located in this area with select residential properties in the direct path of the alternatives. All historic evidence reviewed suggests that this area has only been occupied by residential structures and therefore does not warrant additional assessments.

One property of interest that does in fact warrant a Phase I ESA is the former Harrison Terminal location. The Harrison Terminal facility is listed on multiple databases (RCRA-

LQG, FINDS, DEER, OH LUST, OH SPILLS, OH Brownfields). Additionally, a former tenant, Reynolds Aluminum Recycling, previously operated an auto salvage and recycling business on the property. This historic land use represents an environmental condition and warrants a Phase I ESA.

It should be noted that this site was identified as an adjacent property to Site 2 (Duke Energy Substation) in the Brent Spence Bridge Replacement/Rehabilitation Project Phase I ESA (April 2010). The Harrison Terminal site was only addressed as an adjacent property, and a full Phase I was not completed. However, a Phase II Assessment was recommended for this site in the April 2010 report based on the historic land use.





NAME:	Third Rock Con	ısultants	DATE:	4-29-10		
TITLE:	Brent Spence E	Bridge Replacement	DISTRICT:	8		
COUNTY/RO	OUTE/SECTION:	HAM-71/75-0.00/	/0.22; KYT0	C Item No. 6-17	PID:	75119
Western Hills Hills Viaduct.	Viaduct in Cincin The eastern and	nati, OH. The north	nern limit of t e study area	the project is app a generally follow	50 feet south of the roximately 800 feet n	orth of the Western
Parcel No./Ov	vner/Address:	Harrison Terminal 018700090154,/ 1			018700090082, 0187 nati OH	00090004,
Project Right-o	of-Way (Row) Re	equirements From	Parcel:			
No New ROW	Strip RO\	W X Minor Ta	ke	Whole Parcel Tak	ke Not Avail	able
LAND USE: Current Land	<b>Use</b> (For Commo	ercial/Industrial land	d use, speci	fy type and tenan	t):	
Vacant, under	rennovation					
	•	al/Industrial land used		pe and tenant):		
Environmental	Records			(Date queried)	(Re	sult)
National Priori	ty List (NPL)			12-24-2009	Not	Listed
•	ve Environmental	I Response, Compe m (CERCLIS)	ensation	12-24-2009	Not	Listed
OEPA Master	Site List (MSL)			12-24-2009	Not	Listed
Resource Cor	nservation and Re	ecovery Act (RCRA	۸)	12-24-2009		Quantity Generator QG)
Bureau of Uno	derground Storag	ge Tank Regulation	(BUSTR)	12-24-2009		ground Storage Tank JST)
Other State/Lo	ocal Lists			12-24-2009	OH BRO	WNFIELDS
NPL/CERCLIS	S/OEPA MSL in v	vicinity (type of facil	ity and locat	tion in relation to	project): NA	
	_		Visual Ins	pection		
UST's			Sı	urface Staining	Observed on 2	006 aerial
AST's			Sł	neens		
Drums			Da	amaged Vegetation	on	
Landfills			0	dors		
Pond/Lagoon			Ot	ther(specify)	Property fence	d, access denied

Phase I ESA required (Yes or No): Yes

NAME:	Third Rock Con	sultants	DATE:	4-29-10		
TITLE:	Brent Spence B	nt Spence Bridge Replacement / Rehabilitation Project				8
COUNTY/RO	COUNTY/ROUTE/SECTION: HAM-71/75-0.00/0.22; KYTC Item No. 6-17					75119
Western Hills Hills Viaduct.	Viaduct in Cincin The eastern and	e southern limit of the proj nati, OH. The northern lim western limits of the study west to the terminus of Ha	nit of th	e project is approxi generally follow the	imately 800 feet n	orth of the Western
Parcel No./Ov	wner/Address:	Chempak / 01870009010	04 – 01	8700090113/ 2261	Spring Grove Ave	enue, Cincinnati OH
Project Right-	of-Way (Row) Re	equirements From Parce	el:			
No New ROW	X Strip ROV	W Minor Take	W	hole Parcel Take	Not Availa	able
LAND USE:						
Current Land	Use (For Comme	ercial/Industrial land use, s	specify	type and tenant):		
Commercial –	Chempak (packa	ging service)				
Past I and Use	• (For Commercia	I/Industrial land use, spec	cify type	e and tenant):		
	•	e / box factory (1981,1950		•	tial / vacant (1891	Sanborn)
Environmenta	l Records			(Date queried)	(Res	sult)
National Prior			Γ	12-24-2009	,	_isted
	ve Environmental nformation Syster	Response, Compensation (CERCLIS)	n	12-24-2009	Not I	_isted
OEPA Master	Site List (MSL)		Ī	12-24-2009	Not I	_isted
Resource Cor	nservation and Re	ecovery Act (RCRA)	Ī	12-24-2009	Not I	_isted
Bureau of Und	derground Storag	e Tank Regulation (BUST	(R)	12-24-2009	Not I	_isted
Other State/Le	ocal Lists			12-24-2009	Not I	_isted
	OEPA MSL in vio	cinity (type of facility and lo	ocation	in relation to proje	ect):	
NA						
		Visua	al Insp	ection		
UST's			Sur	face Staining		
AST's			She	eens		
Drums			Dar	naged Vegetation		
Landfills			Odd	ors		
Pond/Lagoon			Oth	er(specify)	No exterior con-	cerns, interior not

NAME:	Third Rock Con	sultants	DATE:	4-29-10				
TITLE:	Brent Spence E	Brent Spence Bridge Replacement / Rehabilitation Project				8		
COUNTY/RO	UTE/SECTION:	HAM-71/75-0.00/0.22;	KYTC	Item No. 6-17	PID:	75119		
Western Hills \ Hills Viaduct. 7	/iaduct in Cincin The eastern and	ne southern limit of the pr nati, OH. The northern li western limits of the stud west to the terminus of h	imit of the	he project is approx generally follow the	imately 800 feet n	orth of the Western		
Parcel No./Owner/Address: Spring Grove Sheet Metal / 018700080061 - 018700080066 / 2426 Spring Grove Avenue, Cincinnati OH								
Project Right-o	of-Way (Row) Re	equirements From Parc	cel:					
No New ROW	X Strip ROV	W Minor Take	V	Whole Parcel Take	Not Availa	able		
LAND USE: Current Land	<b>Use</b> (For Comme	ercial/Industrial land use,	, specif	y type and tenant):				
Commercial – S	Spring Grove Sh	eet Metal (sheet metal fa	abricatio	on)				
	`	al/Industrial land use, spe I, 1950 Sanborn), residel		,				
Environmental	Records			(Date queried)	(Res	sult)		
National Priorit	ty List (NPL)			12-24-2009	Not	Listed		
	e Environmental formation Syster	l Response, Compensati m (CERCLIS)	ion	12-24-2009	Not	Listed		
OEPA Master	Site List (MSL)			12-24-2009	Not	Listed		
Resource Con	servation and Re	ecovery Act (RCRA)		12-24-2009	Not	Listed		
Bureau of Und	erground Storag	je Tank Regulation (BUS	STR)	12-24-2009	Not	Listed		
Other State/Lo	cal Lists		i	12-24-2009	Not	Listed		
NPL/CERCLIS	S/OEPA MSL in v	vicinity (type of facility an	nd locati	ion in relation to pro	oject): NA			
		Visu	ual Insp	pection				
UST's			Su	rface Staining				
AST's			Sh	eens				
Drums			Da	maged Vegetation				
Landfills			Oc	dors				
Pond/Lagoon			Ot	her(specify)	No exterior con examined	cerns, interior not		

NAME:	Third Rock Con	sultants	DATE:	4-29-10	
TITLE:	Brent Spence B	ridge Replacement / Rehabili	DISTRICT:	8	
COUNTY/RO	OUTE/SECTION:	HAM-71/75-0.00/0.22; KYT	PID:	75119	
Western Hills Hills Viaduct.	Viaduct in Cincin The eastern and	e southern limit of the project nati, OH. The northern limit of western limits of the study are west to the terminus of Harris	the project is apprea generally follow	oximately 800 feet r	north of the Western
Parcel No./Ov	wner/Address:	KAO / 018700100101 / 2535	Spring Grove Ave	nue, Cincinnati OH	
Project Right-	of-Way (Row) Re	equirements From Parcel:			
No New ROW	X Strip ROV	V Minor Take	Whole Parcel Tak	xe Not Avail	lable
LAND USE:					
	Use (For Comme	ercial/Industrial land use, spec	cify type and tenan	t):	
Commercial / I	Industrial – KAO (	personal hygiene products)			
Past I and Use	• (For Commercia	l/Industrial land use, specify t	vne and tenant):		
	,	wn (1950, 1964, 1981 aerial i	,		
Environmenta	l Records		(Date queried)	(Re	sult)
National Prior			12-24-2009	•	Listed
	ve Environmental	Response, Compensation n (CERCLIS)	12-24-2009	Not	Listed
OEPA Master	Site List (MSL)		12-24-2009	Not	Listed
Resource Cor	nservation and Re	ecovery Act (RCRA)	12-24-2009	RCRA-Small Quar	ntity Generator (SQG)
Bureau of Und	derground Storag	e Tank Regulation (BUSTR)	12-24-2009	Not	Listed
Other State/Lo	ocal Lists		12-24-2009	Not	Listed
NPL/CERCLIS/	OEPA MSL in vio	cinity (type of facility and locat	ion in relation to pr	oject):	
INA					
		Visual In:	_		
UST's		S	Surface Staining		
AST's		S	Sheens		
Drums			Damaged Vegetation	on	
Landfills		C	Odors		
Pond/Lagoon		C	Other(specify)	No exterior cor examined	ncerns, interior not

Phase I ESA required (Yes or No): No

NAME:	Third Rock Consu	ultants	DATE:	4-29-10					
TITLE:	Brent Spence Brid	dge Replacement / Re	DISTRICT:	8					
COUNTY/RO	OUTE/SECTION:	HAM-71/75-0.00/0.22;	; KYTC	Item No. 6-17	PID:	75119			
Western Hills Y Hills Viaduct.	PROJECT DESCRIPTION: The southern limit of the project is approximately 550 feet south of the midpoint of the Western Hills Viaduct in Cincinnati, OH. The northern limit of the project is approximately 800 feet north of the Western Hills Viaduct. The eastern and western limits of the study area generally follow the existing alignment of I-75 extended east to McMicken Avenue and west to the terminus of Harrison Avenue.								
Parcel No./Owner/Address: Designer Auto / 018600060130 – 018600060134, 018600060151, 018600060081 – 018600060082 / 2147 Spring Grove Avenue, Cincinnati OH									
Project Right-c	of-Way (Row) Req	uirements From Pard	cel:						
No New ROW	X Strip ROW	Minor Take	V	Whole Parcel Take	Not Availa	able			
LAND USE: Current Land	<b>Use</b> (For Commerc	cial/Industrial land use	, specif	y type and tenant):					
Commercial – I	Metzger Machine (	machine shop)							
	•	Industrial land use, spe Sanborn), vacant (195		•	DR)				
Environmental	Records			(Date queried)	(Res	sult)			
National Priori	ty List (NPL)		,	12-24-2009	Not I	Listed			
	re Environmental R formation System	Response, Compensat (CERCLIS)	ion	12-24-2009	Not I	Listed			
OEPA Master	Site List (MSL)			12-24-2009	Not I	Listed			
Resource Con	servation and Rec	overy Act (RCRA)		12-24-2009		ally Exempt Small erator (CESQG)			
Bureau of Und	lerground Storage	Tank Regulation (BUS	STR)	12-24-2009	Not I	Listed			
Other State/Lo	ocal Lists			12-24-2009	Not I	Listed			
NPL/CERCLIS	S/OEPA MSL in vic	sinity (type of facility ar	nd locati	ion in relation to pro	ject): NA				
		Visi	ual Insp	pection					
UST's			Su	rface Staining					
AST's			Sh	eens					
Drums			Da	maged Vegetation					
Landfills			Oc	lors					
Pond/Lagoon			Otl	her(specify)	No exterior con-	cerns, interior not			

NAME:	Third Rock Consultants	DATE:	4-29-10		
TITLE:	Brent Spence Bridge Replacement / Rel	DISTRICT:	8		
COUNTY/RC	HAM-71/75-0.00/0.22;	KYTC	Item No. 6-17	PID:	75119
Western Hills Y	SCRIPTION: The southern limit of the province of the province of the province of the study of th	mit of tl dy area	he project is approx generally follow the	imately 800 feet no	orth of the Western
Parcel No./Ow	vner/Address: BP / 018600060150, 016 Cincinnati OH	860006	60135 - 018600060	138/ 2139 Spring (	Grove Avenue,
Project Right-c	of-Way (Row) Requirements From Parc	el:			
No New ROW	X Strip ROW Minor Take	V	Vhole Parcel Take	Not Availa	able
LAND USE:					
Current Land	Use (For Commercial/Industrial land use,	specif	y type and tenant):		
Commercial – I	Metzger Machine (machine shop)				
	(For Commercial/Industrial land use, spe		•		
Environmental	· · · · · · · · · · · · · · · · · · ·		(Date queried)	(Res	ult)
National Priori		ı	12-24-2009	,	isted
	re Environmental Response, Compensation formation System (CERCLIS)	on	12-24-2009	Not L	isted
OEPA Master	Site List (MSL)		12-24-2009	Not L	isted
Resource Con	servation and Recovery Act (RCRA)		12-24-2009		ally Exempt Small rator (CESQG)
Bureau of Und	lerground Storage Tank Regulation (BUS	TR)	12-24-2009	Not L	isted
Other State/Lo	ocal Lists		12-24-2009	Not L	isted
NPL/CERCLIS	S/OEPA MSL in vicinity (type of facility and	d locati	ion in relation to pro	ject): NA	
	Visu	ıal Insp	pection		
UST's		Su	rface Staining		
AST's		Sh	eens		
Drums		Da	maged Vegetation		
Landfills		Oc	lors		
Pond/Lagoon		Otl	her(specify)	No exterior cond	cerns, interior not

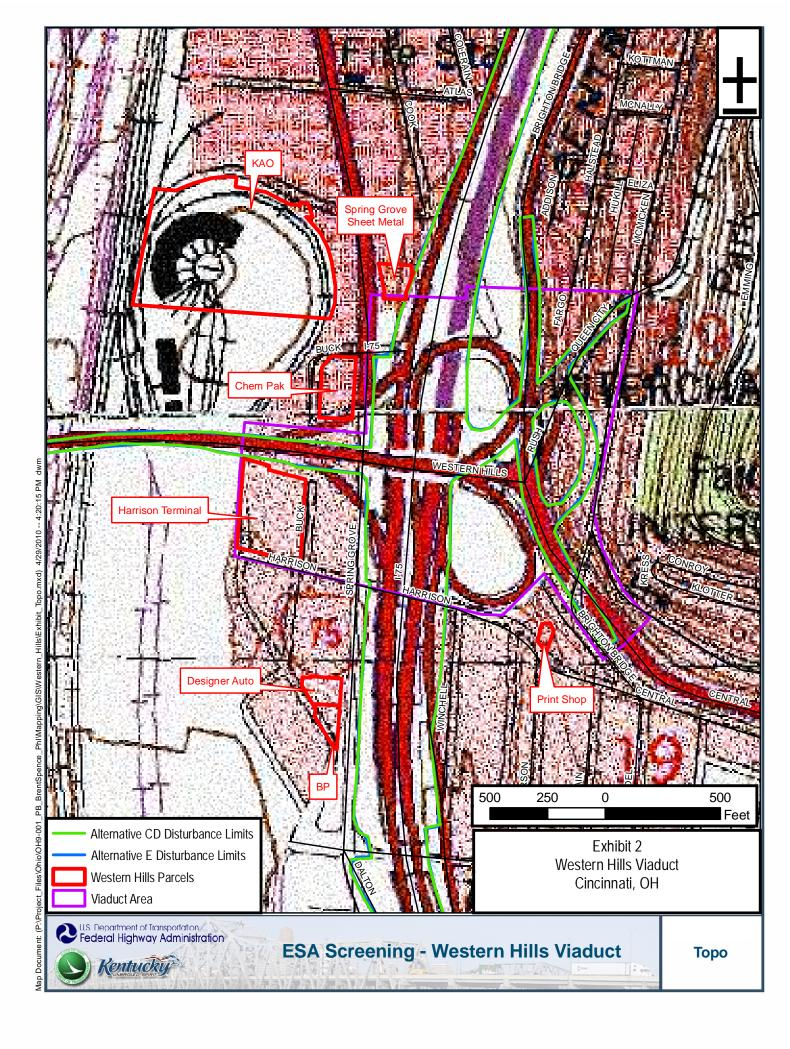
Phase I ESA required (Yes or No): No

NAME:	Third Rock Con	ısultants	DATE:	4-29-10		
TITLE:	Brent Spence B	Bridge Replacement /	DISTRICT:	8		
COUNTY/RO	OUTE/SECTION:	HAM-71/75-0.00/0	.22; KYTC	C Item No. 6-17	PID:	75119
Western Hills Hills Viaduct.	Viaduct in Cincin The eastern and	ne southern limit of the nati, OH. The northe western limits of the west to the terminus	rn limit of t study area	the project is approxi a generally follow the	mately 800 feet no	orth of the Western
Parcel No./Ov	vner/Address:	Residential propertie Avenue / McMillan S				/ / McMicken
Project Right-	of-Way (Row) Re	equirements From F	Parcel:			
No New ROW	Strip ROV	W Minor Take	e\	Whole Parcel Take	X Not Availa	able
LAND USE: Current Land	Use (For Comme	ercial/Industrial land (	use, specif	fy type and tenant):		
Residential						
Past Land Use Residential	(For Commercia	al/Industrial land use,	specify typ	pe and tenant):		
Environmental	l Records			(Date queried)	(Res	ult)
National Prior	ity List (NPL)			12-24-2009	Not L	isted
	ve Environmental nformation Syster	l Response, Compen m (CERCLIS)	sation	12-24-2009	Not I	isted
OEPA Master	Site List (MSL)			12-24-2009	Not L	isted
Resource Cor	nservation and Re	ecovery Act (RCRA)		12-24-2009	Not L	isted
Bureau of Und	derground Storag	ge Tank Regulation (E	BUSTR)	12-24-2009	Not L	isted
Other State/Lo	ocal Lists			12-24-2009	Not L	isted
NPL/CERCLIS	S/OEPA MSL in v	vicinity (type of facility	y and locat	ion in relation to pro	ject): NA	
		•	Visual Ins	pection		
UST's				urface Staining		
AST's			Sh	neens		
Drums			Da	amaged Vegetation		
Landfills			Od	dors		
Pond/Lagoon			Ot	her(specify)	No exterior condexamined	cerns, interior not

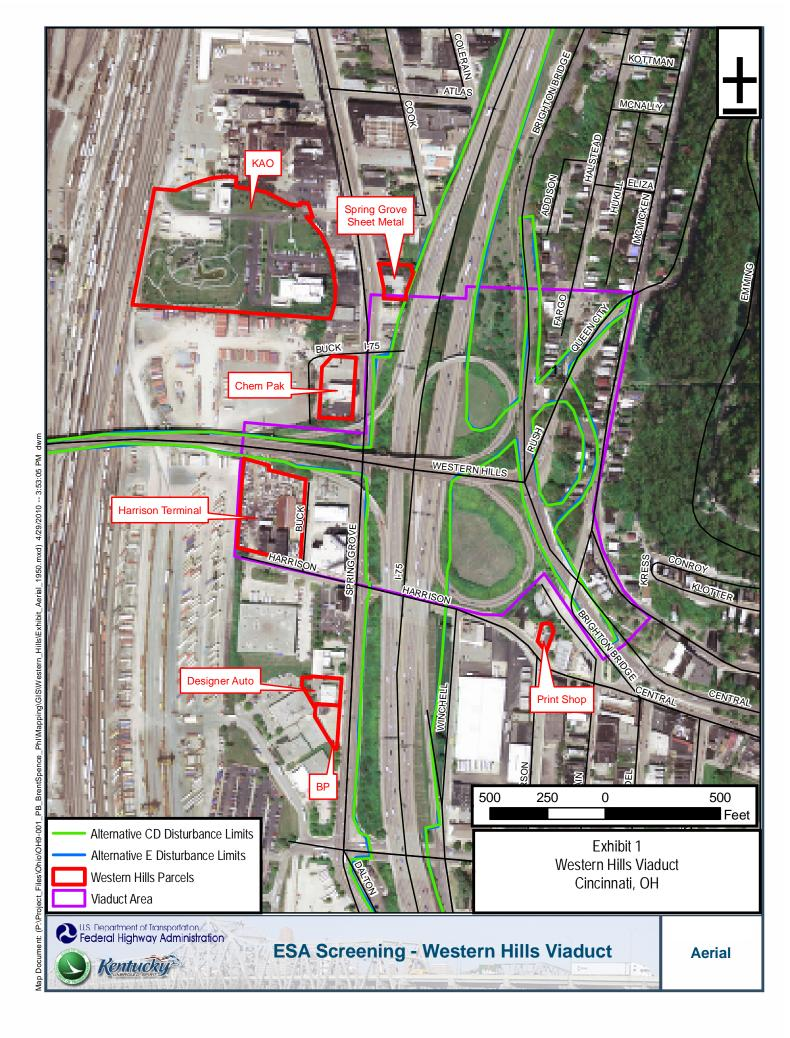
NAME:	Third Rock Consultants  Brent Spence Bridge Replacement / Rehabilitation Project				DATE:	4-29-10
TITLE:					DISTRICT:	8
COUNTY/RO	COUNTY/ROUTE/SECTION: HAM-71/75-0.00/0.22; KYTC Item No. 6-17			PID:	75119	
Western Hills Hills Viaduct.	Viaduct in Cincin The eastern and	e southern limit of the parti, OH. The northern western limits of the student to the terminus of	limit of the limit	he project is approx generally follow the	imately 800 feet no	orth of the Western
Parcel No./Ov	vner/Address:	Print Shop / 0187000	70205 / 1	1120 Harrison Aven	ue , Cincinnati OH	
Project Right-	of-Way (Row) Re	equirements From Pa	rcel:			
No New ROW	X Strip ROV	W Minor Take	V	Whole Parcel Take	Not Availa	ible
LAND USE:						
Current Land	Use (For Comme	ercial/Industrial land us	e, specif	y type and tenant):		
Commercial –	High Craft Printin	g (print shop)				
	,	l/Industrial land use, sp Sanborn), Machine Sh		•		
<b>Environmenta</b>	l Records			(Date queried)	(Res	ult)
National Prior	ity List (NPL)		,	12-24-2009	Not I	_isted
	ve Environmental nformation Syster	Response, Compensa n (CERCLIS)	ation	12-24-2009	Not I	isted
OEPA Master	Site List (MSL)			12-24-2009	Not I	isted
Resource Conservation and Recovery Act (RCRA)				12-24-2009	Not Listed	
Bureau of Underground Storage Tank Regulation (BUSTR)			JSTR)	12-24-2009	Not Listed	
Other State/Local Lists			12-24-2009	Not Listed		
NPL/CERCLIS/	OEPA MSL in vid	cinity (type of facility an	nd locatio	n in relation to proje	ect):	
NA						
		Vis	sual Insp	nection		
UST's			_	rface Staining		
AST's			Sh	eens		
Drums			Da	maged Vegetation		
Landfills			Oc	dors		
Pond/Lagoon O		her(specify)	No exterior concerns, interior not examined			

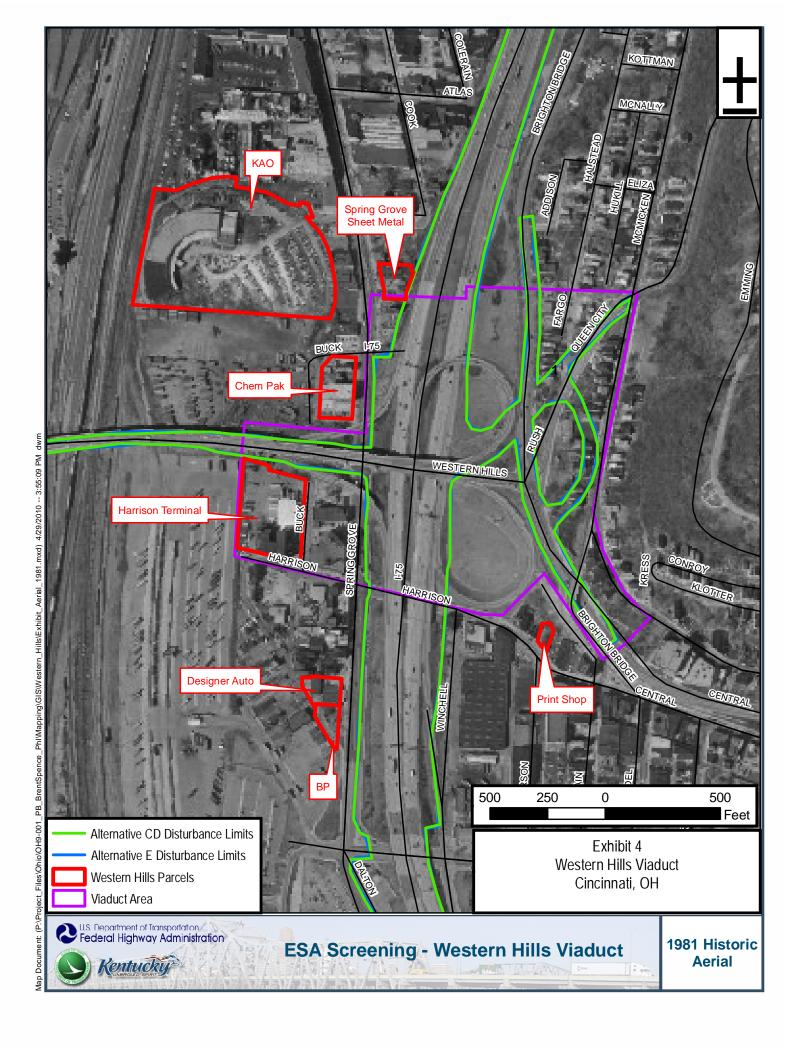
Phase I ESA required (Yes or No): No

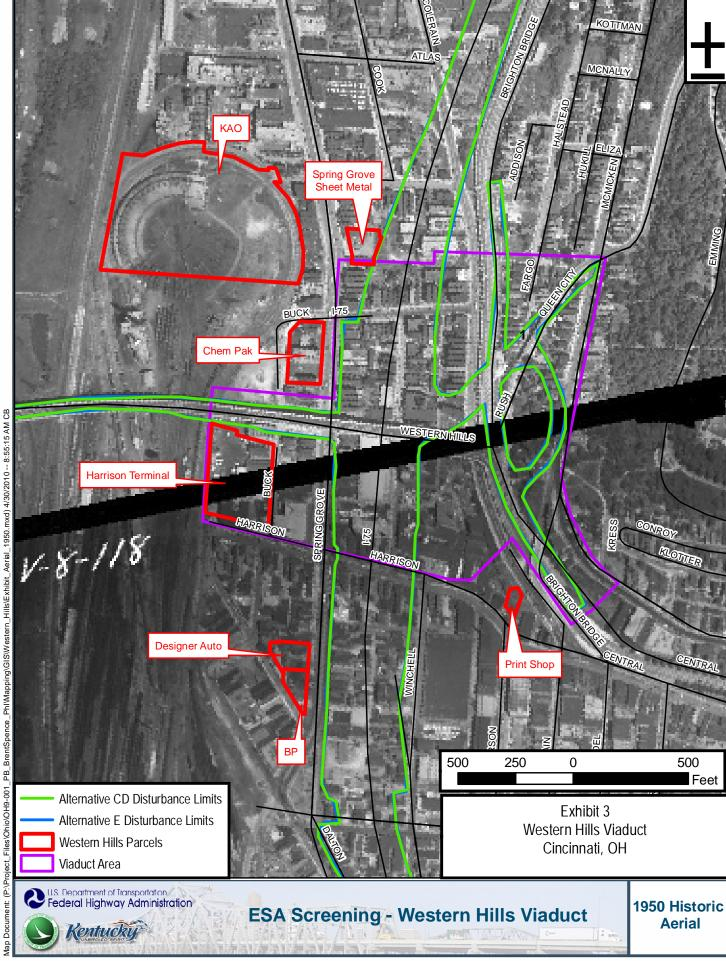














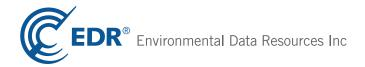
#### **BSB**

Cincinatti, OH 45202

Inquiry Number: 02663392.1r

December 24, 2009

# **EDR DataMap™ Area Study**



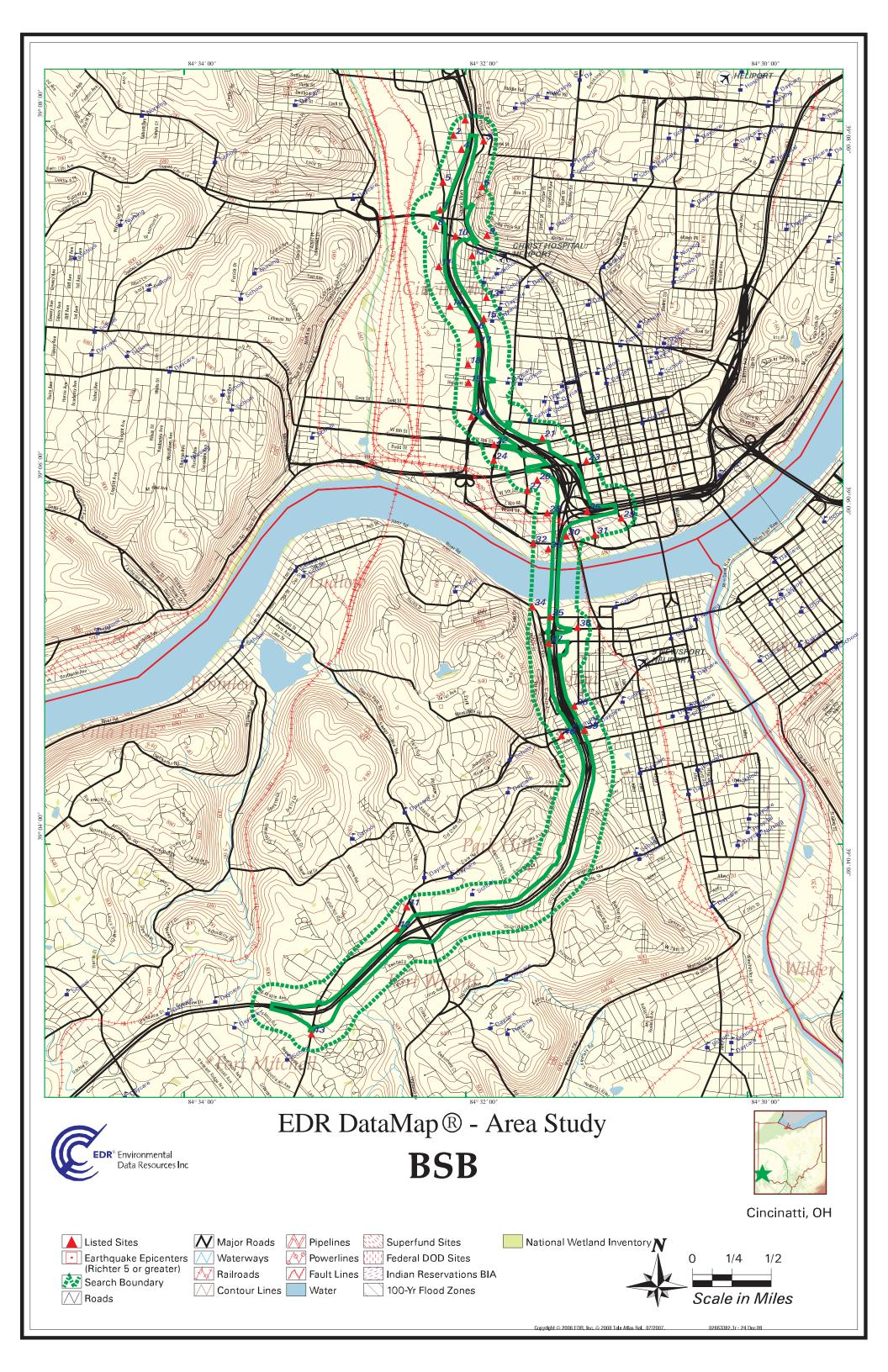
Thank you for your business.
Please contact EDR at 1-800-352-0050
with any questions or comments.

#### **Disclaimer - Copyright and Trademark Notice**

This Report contains certain information obtained from a variety of public and other sources reasonably available to Environmental Data Resources, Inc. It cannot be concluded from this Report that coverage information for the target and surrounding properties does not exist from other sources. NO WARRANTY EXPRESSED OR IMPLIED, IS MADE WHATSOEVER IN CONNECTION WITH THIS REPORT. ENVIRONMENTAL DATA RESOURCES, INC. SPECIFICALLY DISCLAIMS THE MAKING OF ANY SUCH WARRANTIES, INCLUDING WITHOUT LIMITATION, MERCHANTABILITY OR FITNESS FOR A PARTICULAR USE OR PURPOSE. ALL RISK IS ASSUMED BY THE USER. IN NO EVENT SHALL ENVIRONMENTAL DATA RESOURCES, INC. BE LIABLE TO ANYONE, WHETHER ARISING OUT OF ERRORS OR OMISSIONS, NEGLIGENCE, ACCIDENT OR ANY OTHER CAUSE, FOR ANY LOSS OF DAMAGE, INCLUDING, WITHOUT LIMITATION, SPECIAL, INCIDENTAL, CONSEQUENTIAL, OR EXEMPLARY DAMAGES. ANY LIABILITY ON THE PART OF ENVIRONMENTAL DATA RESOURCES, INC. IS STRICTLY LIMITED TO A REFUND OF THE AMOUNT PAID FOR THIS REPORT. Purchaser accepts this Report "AS IS". Any analyses, estimates, ratings, environmental risk levels or risk codes provided in this Report are provided for illustrative purposes only, and are not intended to provide, nor should they be interpreted as providing any facts regarding, or prediction or forecast of, any environmental risk for any property. Only a Phase I Environmental Site Assessment performed by an environmental professional can provide information regarding the environmental risk for any property. Additionally, the information provided in this Report is not to be construed as legal advice.

Copyright 2006 by Environmental Data Resources, Inc. All rights reserved. Reproduction in any media or format, in whole or in part, of any report or map of Environmental Data Resources, Inc., or its affiliates, is prohibited without prior written permission.

EDR and its logos (including Sanborn and Sanborn Map) are trademarks of Environmental Data Resources, Inc. or its affiliates. All other trademarks used herein are the property of their respective owners.



#### TARGET PROPERTY INFORMATION

#### **ADDRESS**

CINCINATTI, OH 45202 CINCINATTI, OH 45202

#### **DATABASES WITH NO MAPPED SITES**

No mapped sites were found in EDR's search of available ("reasonably ascertainable ") government records within the requested search area for the following databases:

#### **FEDERAL RECORDS**

NPL	National Priority List
-----	------------------------

Proposed NPL Proposed National Priority List Sites Delisted NPL National Priority List Deletions

NPL LIENS..... Federal Superfund Liens

CERCLIS...... Comprehensive Environmental Response, Compensation, and Liability Information System

LUCIS\_\_\_\_\_\_ Land Use Control Information System CONSENT\_\_\_\_\_ Superfund (CERCLA) Consent Decrees

DEBRIS REGION 9...... Torres Martinez Reservation Illegal Dump Site Locations

MINES...... Mines Master Index File SSTS...... Section 7 Tracking Systems

ICIS...... Integrated Compliance Information System

SCRD DRYCLEANERS...... State Coalition for Remediation of Drycleaners Listing

#### STATE AND LOCAL RECORDS

OH SHWS...... This state does not maintain a SHWS list. See the Federal CERCLIS list and Federal

NPL list.

OH TOWNGAS..... DERR Towngas Database

OH SWF/LF..... Licensed Solid Waste Facilities
KY SWF/LF..... Solid Waste Facilities List

OH UIC......Underground Injection Wells Listing

OH HIST LF..... Old Solid Waste Landfill KY HIST LF.... Historical Landfills

OH ENG CONTROLS...... Sites with Engineering Controls KY ENG CONTROLS..... Engineering Controls Site Listing

OH INST CONTROL...... Sites with Institutional Engineering Controls

OH HIST ENG CONTROLS... Operation & Maintenance Agreements Database

KY LEAD..... Environmental Lead Program Report Tracking Database

OH COAL ASH..... Coal Ash Disposal Site Listing

OH CRO..... Cessation of Regulated Operations Facility Listing

#### TRIBAL RECORDS

INDIAN RESERV..... Indian Reservations

INDIAN UST...... Underground Storage Tanks on Indian Land

INDIAN VCP..... Voluntary Cleanup Priority Listing

#### **SURROUNDING SITES: SEARCH RESULTS**

Surrounding sites were identified.

Page numbers and map identification numbers refer to the EDR Radius Map report where detailed data on individual sites can be reviewed.

Sites listed in **bold italics** are in multiple databases.

Unmappable (orphan) sites are not considered in the foregoing analysis.

#### **FEDERAL RECORDS**

CERC-NFRAP: Archived sites are sites that have been removed and archived from the inventory of CERCLIS sites. Archived status indicates that, to the best of EPA's knowledge, assessment at a site has been completed and that EPA has determined no further steps will be taken to list this site on the National Priorities List (NPL), unless information indicates this decision was not appropriate or other considerations require a recommendation for listing at a later time. This decision does not necessarily mean that there is no hazard associated with a given site; it only means that, based upon available information, the location is not judged to be a potential NPL site.

A review of the CERC-NFRAP list, as provided by EDR, and dated 06/23/2009 has revealed that there is

1 CERC-NFRAP site within the searched area.

Site	Address	Map ID	Page
KELLY KOETT INSTRUMENT COMPANY	930 YORK STREET	13	100

RCRA-TSDF: RCRAInfo is EPA's comprehensive information system, providing access to data supporting the Resource Conservation and Recovery Act (RCRA) of 1976 and the Hazardous and Solid Waste Amendments (HSWA) of 1984. The database includes selective information on sites which generate, transport, store, treat and/or dispose of hazardous waste as defined by the Resource Conservation and Recovery Act (RCRA). Transporters are individuals or entities that move hazardous waste from the generator offsite to a facility that can recycle, treat, store, or dispose of the waste.

A review of the RCRA-TSDF list, as provided by EDR, and dated 11/12/2008 has revealed that there is 1 RCRA-TSDF site within the searched area.

Site	Address	Map ID	Page
POWELL WM CO	2503 SPRING GROVE AVENU	5	15

RCRA-LQG: RCRAInfo is EPA's comprehensive information system, providing access to data supporting the Resource Conservation and Recovery Act (RCRA) of 1976 and the Hazardous and Solid Waste Amendments (HSWA) of 1984. The database includes selective information on sites which generate, transport, store, treat and/or dispose of hazardous waste as defined by the Resource Conservation and Recovery Act (RCRA). Large quantity generators (LQGs) generate over 1,000 kilograms (kg) of hazardous waste, or over 1 kg of acutely hazardous waste per month.

A review of the RCRA-LQG list, as provided by EDR, and dated 11/12/2008 has revealed that there are 2 RCRA-LQG sites within the searched area.

Site	Address	Map ID	Page
POWELL WM CO	2503 SPRING GROVE AVENU	5	15
HARRISON TERMINAL *	1220 HARRISON AVE	8	46

RCRA-SQG: RCRAInfo is EPA's comprehensive information system, providing access to data supporting the Resource Conservation and Recovery Act (RCRA) of 1976 and the Hazardous and Solid Waste Amendments (HSWA) of 1984. The database includes selective information on sites which generate, transport, store, treat and/or dispose of hazardous waste as defined by the Resource Conservation and Recovery Act (RCRA). Small quantity generators (SQGs) generate between 100 kg and 1,000 kg of hazardous waste per month.

A review of the RCRA-SQG list, as provided by EDR, and dated 11/12/2008 has revealed that there are 20 RCRA-SQG sites within the searched area.

Site	Address	Map ID	Page
SIDNEY PRINTINGL WORKS INC	2611 COLERAIN AVE	4	9
UNITED SIGNS INC	1030 STRAIGHT ST	4	12
JOHN S SWIFT CO INC	2524 SPRING GROVE AVE	5	24
KAO BRANDS CO	2535 SPRING GROVE AVE	<i>5</i>	30
MOELLERING INDUSTRIES	1213 YORK ST	11	53
PHILLIPS SUPPLY CO	1 CROSLEY FIELD LN	11	<i>56</i>
SOUTHWEST OH REGIONAL TRANSIT	1401 BANK ST	11	63

Site	Address	Map ID	Page
MODERN DISPLAYS	2160 KINDEL AVE	12	90
PORTER-GUERTIN CO	2150 COLERAIN AVENUE	12	91
BERMAN PRINTING CO	1635 WESTERN AVE	16	106
BERMAN PRINTING COMPANY	1441 WESTERN AVE	18	120
BUDGET RENT A CAR OF CINCINNAT	1017 HOPKINS	19	124
FOXMEYER DRUG CO	925 FREEMAN AVE	20	131
KEY TRUCK SALES	1001 GEST ST	20	134
CHEVRON STATION 123495 *	811 W 8TH AND LINN	22	145
FULLER FORD	900 W 8TH ST	22	151
ALLRIGHT PARKING	605 PLUM ST #6903	23	157
SQUERI FOODS SERVICE INC	49 CENTRAL AVE B	25	163
CINCINNATI GOLD & SILVER REFIN	316 W FOURTH ST	25	179
UNITED PARCEL SERVICE	500 GEST STREET	27	190

RCRA-CESQG: RCRAInfo is EPA's comprehensive information system, providing access to data supporting the Resource Conservation and Recovery Act (RCRA) of 1976 and the Hazardous and Solid Waste Amendments (HSWA) of 1984. The database includes selective information on sites which generate, transport, store, treat and/or dispose of hazardous waste as defined by the Resource Conservation and Recovery Act (RCRA). Conditionally exempt small quantity generators (CESQGs) generate less than 100 kg of hazardous waste, or less than 1 kg of acutely hazardous waste per month.

A review of the RCRA-CESQG list, as provided by EDR, and dated 11/12/2008 has revealed that there are 18 RCRA-CESQG sites within the searched area.

Site	Address	Map ID	Page
BP OIL CO SITE 09138	2139 SPRING GROVE AVE	11	82
DESIGNER CUSTOMS & AUTO SHOP	2147 SPRING GROVE AVE	11	83
CONTRACT SWEEPERS	2143 KINDEL AVE	12	88
YOUNG AND BERTKE CO	2145 PATTERSON ST	12	94
GOLD MEDAL PRODUCTS CO	1825 FREEMAN AVE	13	98
THE CINCINNATI ENQUIRER	1531 WESTERN AVE	17	108
PAINTYME INC	1420 DENMAN ST	18	117
SUNOCO SERVICE STATION	901 W EIGHTH ST	22	154
GOODMAN IB MFG CO INC	314 JOHN ST	<i>25</i>	170
INTERSTATE BRANDS CORPORATION	747 W FIFTH ST	26	188
NATIONAL UNDERWRITER CO	505 GEST ST	27	196
HORIZON ENVIRONMENTAL GROUP	700 W PETE ROSE WAY	<b>30</b>	204
BP FACILITY #22277	610 WEST 4TH ST	<i>36</i>	231
RIDGEVIEW LINCOLN MERCURY, INC	633 W. THIRD STREET	36	244
STOP-N-GO	542 WEST 12TH STREET	39	260
A. F. RIEDINGER & SONS	502 W. 12TH STREET	39	263
MARSHALL DODGE, INC. +++	555 PIKE STREET	39	271
KROGER CO-STORE 277	2156 DIXIE HWY	43	308

RCRA-NonGen: RCRAInfo is EPA's comprehensive information system, providing access to data supporting the Resource Conservation and Recovery Act (RCRA) of 1976 and the Hazardous and Solid Waste Amendments (HSWA) of 1984. The database includes selective information on sites which generate, transport, store, treat and/or dispose of hazardous waste as defined by the Resource Conservation and Recovery Act (RCRA). Non-Generators do not presently generate hazardous waste.

A review of the RCRA-NonGen list, as provided by EDR, and dated 11/12/2008 has revealed that there

are 24 RCRA-NonGen sites within the searched area.

Site	Address	Map ID	Page
PRIDE CAST METALS	2737 COLERAIN AVE	2	6
KS DESIGNS INC	2449 W MCMICKEN AVE	6	39
CSX TRANSPORTATION INC	2261 BUCK STREET	7	40
GOLD MEDAL PRODUCTS CO	2001 DALTON AVE	11	58
GOLD MEDAL PRODUCTS CO	ONE CLOPAY SQUARE	11	59
CSXI	2149 WESTERN AVE	11	77
YELLOW CAB CO	1110 KENNER ST	18	111
GREYHOUND LINES INC	1130 KENNER ST	18	115
CINCINNATI ENQUIRER THE	312 ELM ST	25	174
LINGER PHOTOENGRAVING INC *	337 W FIFTH ST	25	182
CINCINNATI CITY OF RIVERFRONT	201 E 2ND ST	29	199
VALLEY ASPHALT CORP PLANT 19	612 W MEHRING WAY	30	201
APEX ENVIRONMENTAL RESOURCES	700 W PETE ROSE WAY	30	206
CINCINNATI COMMERCIAL WAREHOUS	49 CENTRAL AVE	31	207
CCL CUSTOM MFG INC	49 CENTRAL AVE	31	209
PERMAKIL INC.	204 CRESCENT AVENUE	34	212
FIFTH STREET SHELL	610 W 5TH ST	36	226
SUPERAMERICA #5541	613 W 4TH ST	36	241
BP OIL CO. GULF PRODUCTS	598 THIRD & PHILADELPHI	36	243
AGFA DIV BAYER CORP	666 FIFTH STREET	37	254
RIVER CENTRAL MOTORS, INC.	670 W FOURTH ST	37	255
A-1 ELECTRIC MOTORS, INC.	662 PIKE ST	40	278
CHEVRON USA INCORPORATIVE #488	1849 DIXIE HIGHWAY	42	290
SPEEDWAY 9521	1845 DIXIE HIGHWAY	42	299

ERNS: The Emergency Response Notification System records and stores information on reported releases of oil and hazardous substances. The source of this database is the U.S. EPA.

A review of the ERNS list, as provided by EDR, and dated 08/31/2009 has revealed that there are 10 ERNS sites within the searched area.

Site	Address	Map ID	Page
2535 SPRING GROVE AVE	2535 SPRING GROVE AVE	5	29
1401 BANK ST	1401 BANK ST	11	62
1401 BANK ST	1401 BANK ST	11	62
2149 WESTERN AVE.	2149 WESTERN AVE.	11	80
640 RICHMOND STREET	640 RICHMOND STREET	21	144
49 CENTRAL AVE	49 CENTRAL AVE	31	209
613 4TH ST	613 4TH ST	36	234
613 WEST 4TH ST	613 WEST 4TH ST	36	234
613 4TH ST	613 4TH ST	36	234
SUPER AMERICA STA NO. 5521 184	SUPER AMERICA STA NO. 5	42	299

HMIRS: The Hazardous Materials Incident Report System contains hazardous material spill incidents reported to the Department of Transportation. The source of this database is the U.S. EPA.

A review of the HMIRS list, as provided by EDR, and dated 10/05/2009 has revealed that there is 1 HMIRS site within the searched area.

Site	Address	Map ID	Page
Not reported	2149 WESTERN AVE	11	78

TRIS: The Toxic Chemical Release Inventory System identifies facilities that release toxic chemicals to the air, water, and land in reportable quantities under SARA Title III, Section 313. The source of this database is the U.S. EPA.

A review of the TRIS list, as provided by EDR, and dated 12/31/2007 has revealed that there are 2 TRIS sites within the searched area.

Site	Address	Map ID	Page
KAO BRANDS CO	2535 SPRING GROVE AVE	5	27
PORTER-GUERTIN CO	2150 COLERAIN AVE	12	91

TSCA: The Toxic Substances Control Act identifies manufacturers and importers of chemical substances included on the TSCA Chemical Substance Inventory list. It includes data on the production volume of these substances by plant site. The United States Environmental Protection Agency has no current plan to update and/or re-issue this database.

A review of the TSCA list, as provided by EDR, and dated 12/31/2002 has revealed that there are 2 TSCA sites within the searched area.

Site	Address	Map ID	Page
THE ANDREW JERGENS COMPANY - C	2535 SPRING GROVE AVENU	5	26
ANDREW JERGENS CO - CINCINNATI	2535 SPRING GROVE AVE	5	28

FTTS: FTTS tracks administrative cases and pesticide enforcement actions and compliance activities related to FIFRA, TSCA and EPCRA (Emergency Planning and Community Right-to-Know Act) over the previous five years. To maintain currency, EDR contacts the Agency on a quarterly basis.

A review of the FTTS list, as provided by EDR, and dated 04/09/2009 has revealed that there are 7 FTTS sites within the searched area.

Site	Address	Map ID	Page
WILLIAM POWELL COMPANY	2503 SPRING GROVE AVENU	5	22
JERGENS COMPANY, ANDREW	2535 SPRING GROVE AVE.	5	28
ANDREW JERGENS COMPANY	2535 SPRING GROVE AVE.	5	28
ANDREWS JERGENS COMPANY	2535 SPRING GROVE AVENU	5	38
CSX SEA-LAND	2149 WESTERN AVE	11	80
CONTINENTAL BAKING CO	640 RICHMOND ST	21	144
RIVERFRONT STADIUM	201 EAST PETE ROSE WAY	29	201

HIST FTTS: A complete administrative case listing from the FIFRA/TSCA Tracking System (FTTS) for all ten EPA regions. The information was obtained from the National Compliance Database (NCDB). NCDB supports the implementation of FIFRA (Federal Insecticide, Fungicide, and Rodenticide Act) and TSCA (Toxic Substances Control Act). Some EPA regions are now closing out records. Because of that, and the fact that some EPA regions are not providing EPA Headquarters with updated records, it was decided to create a HIST FTTS database. It included records that may not be included in the newer FTTS database updates. This database is no longer updated.

A review of the HIST FTTS list, as provided by EDR, and dated 10/19/2006 has revealed that there are 4 HIST FTTS sites within the searched area.

Site	Address	Map ID	Page
ANDREW JERGENS COMPANY	2535 SPRING GROVE AVE.	5	28
CSX SEA-LAND	2149 WESTERN AVE	11	<i>80</i>
CONTINENTAL BAKING CO	640 RICHMOND ST	21	144
RIVERFRONT STADIUM	201 EAST PETE ROSE WAY	29	201

MLTS: The Material Licensing Tracking System is maintained by the Nuclear Regulatory Commission and contains a list fo approximately 8,100 sites which possess or use radioactive materials and are subject to NRC licensing requirements.

A review of the MLTS list, as provided by EDR, and dated 09/25/2009 has revealed that there are 3 MLTS sites within the searched area.

Address	Map ID	Page
2503-31 SPRING GROVE AV	5	23
2535 SPRING GROVE AVE	5	27
644 LINN ST	24	162
	2503-31 SPRING GROVE AV 2535 SPRING GROVE AVE	2503-31 SPRING GROVE AV 5 2535 SPRING GROVE AVE 5

FINDS: The Facility Index System contains both facility information and "pointers" to other sources of information that contain more detail. These include: RCRIS; Permit Compliance System (PCS); Aerometric Information Retrieval System (AIRS); FATES (FIFRA [Federal Insecticide Fungicide Rodenticide Act] and TSCA Enforcement System, FTTS [FIFRA/TSCA Tracking System]; CERCLIS; DOCKET (Enforcement Docket used to manage and track information on civil judicial enforcement cases for all environmental statutes); Federal Underground Injection Control (FURS); Federal Reporting Data System (FRDS); Surface Impoundments (SIA); TSCA Chemicals in Commerce Information System (CICS); PADS; RCRA-J (medical waste transporters/disposers); TRIS; and TSCA. The source of this database is the U.S. EPA/NTIS.

A review of the FINDS list, as provided by EDR, and dated 10/19/2009 has revealed that there are 95 FINDS sites within the searched area.

Site	Address	Map ID	Page
KLUENER PACKING CO	2842 MASSACHUSETTS AVE	1	5
PRIDE CAST METALS	2735 COLERAIN AVE	2	5
PRIDE CAST METALS	2737 COLERAIN AVE	2	6
CONWAY CLUTCH CO	2745 COLERAIN AVE	2	7
SIDNEY PRINTINGL WORKS INC	2611 COLERAIN AVE	4	9
UNITED SIGNS INC	1030 STRAIGHT ST	4	12
ANDREW JERGENS CO	1241 DRAPER ST	5	14
POWELL WM CO	2503 SPRING GROVE AVENU	5	15
WILLIAM POWELL VALVE CO	2525 SPRING GROVE AVE	5	23
JOHN S SWIFT CO INC	2524 SPRING GROVE AVE	5	24

Site	Address	Map ID	Page
INWOOD AUTOMOTIVE PRODUCTS CO.	2530 SPRING GROVE AVENU	5	26
KAO BRANDS CO	2535 SPRING GROVE AVE	5	30
KS DESIGNS INC	2449 W MCMICKEN AVE	6	39
CSX TRANSPORTATION INC	2261 BUCK STREET	7	40
CHEM PACK INC	2261 SPRING GROVE AVE	7	44
HARRISON TERMINAL *	1220 HARRISON AVE	8	46
REYNOLDS ALUMINUM RECYCLING CO	2225 BUCK ST	8	50
MOELLERING INDUSTRIES INC	1213 W YORK ST	11	52
PHILLIPS SUPPLY CO	1 CROSLEY FIELD LN	11	<i>56</i>
GOLD MEDAL PRODUCTS CO	2001 DALTON AVE	11	58
GOLD MEDAL PRODUCTS CO	ONE CLOPAY SQUARE	11	59
SOUTHWEST OH REGIONAL TRANSIT	1401 BANK ST	11	63
CSX SEA-LAND	2149 WESTERN AVE	11	80
BP OIL CO SITE 09138	2139 SPRING GROVE AVE	11	82
DESIGNER CUSTOMS & AUTO SHOP	2147 SPRING GROVE AVE	11	83
CONTRACT SWEEPERS	2143 KINDEL AVE	12	88
KAISER FOODS	2155 KINDEL AVE	12	89
MODERN DISPLAYS	2160 KINDEL AVE	12	90
PORTER-GUERTIN CO	2150 COLERAIN AVENUE	12	91
YOUNG AND BERTKE CO	2145 PATTERSON ST	12	94
NATIONAL FLAG CO	1819 FREEMAN AVE	13	97
GOLD MEDAL PRODUCTS CO	1825 FREEMAN AVE	13	98
VALLEY NATIONAL GASES INC	1151 FINDLAY ST	14	103
GEORGE W HAYS ELEMENTARY SCHOO		15	103
SANDS ELEMENTARY SCHOOL	940 POPLAR ST	15	104
AMERITECH *	1036 W LIBERTY ST	16	105
BERMAN PRINTING CO	1635 WESTERN AVE	16	106
THE CINCINNATI ENQUIRER	1531 WESTERN AVE	17	108
YELLOW CAB CO	1110 KENNER ST	18	111
GREYHOUND LINES INC	1130 KENNER ST	18	115
PAINTYME INC	1420 DENMAN ST	18	117
BERMAN PRINTING COMPANY	1441 WESTERN AVE	18	120
SITE STORE 82	1205 WESTERN AVE	19	122
BUDGET RENT A CAR OF CINCINNAT FOXMEYER DRUG CO	1017 HOPKINS 925 FREEMAN AVE	19 20	124 131
KEY TRUCK SALES	1001 GEST ST	20	131
RIM AND WHEEL SERVICE INC	1014 GEST STREET	20	13 <del>4</del> 137
CONTINENTAL BAKING CO	640 RICHMOND ST	20 <b>21</b>	137 <b>144</b>
CHEVRON STATION 123495 *	811 W 8TH AND LINN	22	145
FULLER FORD	900 W 8TH ST	22	143 151
PROVIDENT BANK CENTRAL PROCESS	801 LINN ST	22	154
SUNOCO SERVICE STATION	901 W EIGHTH ST	22	154
BORGERS QUEENSGATE *	811 W EIGHTH AND LINN S	22	156
ALLRIGHT PARKING	605 PLUM ST #6903	23	159
STOWE ADULT CENTER	635 W SEVENTH ST	23	159
SQUERI FOODS SERVICE INC	49 CENTRAL AVE B	25 25	163
GOODMAN IB MFG CO INC	314 JOHN ST	25 25	170
T-MOBILE CINCINNATI MSC *	312 ELM STREET	25	173
DUKE ASSOCIATES S AND L DATA B	312 PLUM ST	25	173
CINCINNATI ENQUIRER THE	312 ELM ST	25	174
CINTI SANITATION DEPT	351 JOHN ST	25	177
CINCINNATI GOLD & SILVER REFIN	316 W FOURTH ST	25 25	179
CONTEMPORARY GALLERIES	221 W FOURTH ST	25	181
ARMSTRONG STATIONERY *	205 WEST FOURTH STREET	25	181
LINGER PHOTOENGRAVING INC *	337 W FIFTH ST	25 25	182
INTERSTATE BRAND CORP.	747 W. 5TH STREET	26	187

Site	Address	Map ID	Page
INTERSTATE BRANDS CORPORATION	747 W FIFTH ST	26	188
UNITED PARCEL SERVICE	500 GEST STREET	27	190
NATIONAL UNDERWRITER CO	505 GEST ST	27	196
CINCINNATI CITY OF RIVERFRONT	201 E 2ND ST	29	199
VALLEY ASPHALT CORP PLANT 19	612 W MEHRING WAY	30	201
B & O WAREHOUSE	621 PETE ROSE WAY	30	204
HORIZON ENVIRONMENTAL GROUP	700 W PETE ROSE WAY	30	204
APEX ENVIRONMENTAL RESOURCES	700 W PETE ROSE WAY	30	206
CCL CUSTOM MFG INC	49 CENTRAL AVE	31	209
PERMAKIL INC.	204 CRESCENT AVENUE	34	212
JOHNSON OIL COMPANY, INC	670 WEST THIRD ST.	35	220
FIFTH STREET SHELL	610 W 5TH ST	36	226
AMERISTOP EXPRESS #815	5TH & PHILADELPHIA, COV	36	227
BP FACILITY #22277	610 WEST 4TH ST	36	231
BP OIL COMPANY	4TH & PHILADELPHIA	36	233
SUPERAMERICA #5541	613 W 4TH ST	36	241
BP OIL CO. GULF PRODUCTS	598 THIRD & PHILADELPHI	36	243
RIDGEVIEW LINCOLN MERCURY, INC	633 W. THIRD STREET	36	244
AGFA DIV BAYER CORP	666 FIFTH STREET	37	254
RIVER CENTRAL MOTORS, INC.	670 W FOURTH ST	37	255
STOP-N-GO	542 WEST 12TH STREET	39	260
A. F. RIEDINGER & SONS	502 W. 12TH STREET	39	263
MARSHALL DODGE, INC. +++	555 PIKE STREET	39	271
A-1 ELECTRIC MOTORS, INC.	662 PIKE ST	40	278
FT WRIGHT MARATHON	1820 DIXIE HIGHWAY	41	280
AMERISTOP EXPRESS #812	1804 DIXIE HIGHWAY	41	284
CHEVRON USA INCORPORATIVE #488	1849 DIXIE HIGHWAY	42	290
SPEEDWAY 9521	1845 DIXIE HIGHWAY	42	299
KROGER CO-STORE 277	2156 DIXIE HWY	43	308

### STATE AND LOCAL RECORDS

KY SHWS: The State Hazardous Waste Sites records are the states' equivalent to CERCLIS. These sites may or may not already be listed on the federal CERCLIS list. Priority sites planned for cleanup using state funds (state equivalent of Superfund) are identified along with sites where cleanup will be paid for by potentially responsible parties. The data come from the Department of Environmental Protection's Uncontrolled Site Branch List.

A review of the KY SHWS list, as provided by EDR, has revealed that there are 4 KY SHWS sites within the searched area.

Site	Address	Map ID	Page
WILLOW RUN DRIVE THRU Facility Status: Closed	918 WILLOW RUN RD	38	259
9TH & 7TH WILLOW RUN Facility Status: Closed	9TH / WILLOW RUN	38	260
BAVARIAN BREWERY Facility Status: Closed	1115 MAIN ST	39	267
ROGER KUCHLE GARAGE INC Facility Status: Active	1817 DIXIE HWY	41	279

OH DERR: The DERR database is an index of sites for which Ohio EPA maintains files. It includes sites with known or suspected contamination, but a site's inclusion in the database does not mean that it is now or has ever been contaminated.

A review of the OH DERR list, as provided by EDR, and dated 11/24/2009 has revealed that there are 3 OH DERR sites within the searched area.

Site	Address	Map ID	Page
CSXT CINCINNATI BUCK ST Activity: VAP	2261 BUCK ST	7	44
HARRISON TERMINAL * Activity: COF	1220 HARRISON AVE	8	46
KELLY KOETT INSTRUMENT CO	930 YORK ST	13	100

OH LUST: The Leaking Underground Storage Tank Incident Reports contain an inventory of reported leaking underground storage tank incidents. The data come from the Department of Commerce Division of State Fire Marshal's List of Reported Petroleum Underground Storage Tank Release Incidents.

A review of the OH LUST list, as provided by EDR, and dated 11/23/2009 has revealed that there are 44 OH LUST sites within the searched area.

Site	Address	Map ID	Page
FR Status: Active FR Status: NFA: No FR Status: Active FR Status: NCR: No *Additional key fields are available in the Facility Status: Active FR Status: NCR: NCR: Additional key fields are available in the Facility Status: Active FR Status: NCR: *Additional key fields are available in the Facility Status: Active FR Status: NCR: *Additional key fields are available in the FR Status: NCR: *Additional key fields are available in the FR Status: NCR: *Additional key fields are available in the FR Status: NCR: *Additional key fields are available in the FR Status: NCR: *Additional key fields are available in the FR Status: NCR: *Additional key fields are available in the FR Status: NCR: *Additional key fields are available in the FR Status: NCR: *Additional key fields are available in the FR Status: NCR: *Additional key fields are available in the FR Status: NCR: *Additional key fields are available in the FR Status: NCR: *Additional key fields are available in the FR Status: NCR: *Additional key fields are available in the FR Status: NCR: *Additional key fields are available in the FR Status: NCR: *Additional key fields are available in the FR Status: NCR: *Additional key fields are available in the FR Status: NCR: *Additional key fields are available in the FR Status: NCR: *Additional key fields are available in the FR Status: *Additional key fields are available in the FR Status: *Additional key fields are available in the FR Status: *Additional key fields are available in the FR Status: *Additional key fields are available in the FR Status: *Additional key fields are available in the FR Status: *Additional key fields are available in the FR Status: *Additional key fields are available in the FR Status: *Additional key fields are available in the FR Status: *Additional key fields are available in the FR Status: *Additional key fields are available in the FR Status: *Additional key fields are available in the FR Status: *Additional key fields are available in the FR Status: *Additional key fields are available in t	o closure report received letter sent the Map Findings section : No Further Action : No closure report received letter sent	1	4
CINCINNATI ABRASIVES FR Status: Inactive FR Status: NFA: N Facility Status: Inactive FR Status: NF.		2	8
GRIMMES AUTO SERV FR Status: Inactive FR Status: NFA: N Facility Status: Inactive FR Status: NF.		3	9
BJ ROWEKAMPS FR Status: Inactive FR Status: NFA: N Facility Status: Inactive FR Status: NFA:		4	11
FORMER WM POWELL CO PROPERTY FR Status: Inactive FR Status: NFA: N Facility Status: Inactive FR Status: NFA:	lo Further Action	5	23
THE ANDREW JERGENS CO. FR Status: Active FR Status: RPT: a p Facility Status: Active FR Status: RPT:	•	5	29
HARRISON TERMINAL * FR Status: Inactive FR Status: NFA: N Facility Status: Inactive FR Status: NFA:		8	46
SUNSET JANITORIAL SUPPLY CO FR Status: Inactive FR Status: NFA: N Facility Status: Inactive FR Status: NFA		10	51
GOLD METAL PRODUCTS FR Status: Inactive FR Status: NFA: N Facility Status: Inactive FR Status: NF.		11	52

Site	Address	Map ID	Page
METRO S.O.R.T.A.  FR Status: Active FR Status: DIS: a FR Status: Active FR Status: DIS: a *Additional key fields are available in Facility Status: Active FR Status: DIS Facility Status: Active FR Status: DIS *Additional key fields are available in	release is disproved  the Map Findings section S: a release is disproved S: a release is disproved	11	65
BP OIL CO. #28352 FR Status: Active FR Status: TR2: T Facility Status: Active FR Status: TR		11	73
CSX INTERMODAL FR Status: Inactive FR Status: NFA: Facility Status: Inactive FR Status: N		11	78
YOUNG & BERTKE FR Status: Active FR Status: NCR: N Facility Status: Active FR Status: NC	2118 WINCHELL AVE No closure report received letter sent R: No closure report received letter sent	12	85
THE CINCINNATI ENQUIRER FR Status: Inactive FR Status: NFA: Facility Status: Inactive FR Status: N		17	108
GREYHOUND LINES INC  FR Status: Active FR Status: NFA: N FR Status: Active FR Status: NFA: N Facility Status: Active FR Status: NF Facility Status: Active FR Status: NF	lo Further Action A: No Further Action	18	115
SITE OIL CO. OF MISSOURI #82 FR Status: Active FR Status: TR2: T Facility Status: Active FR Status: TR		19	122
BUDGET RENT A CAR OF CINCINNA FR Status: Inactive FR Status: NFA: Facility Status: Inactive FR Status: N	No Further Action	19	124
BRINK'S INCORPORATED FR Status: Active FR Status: NCR: N Facility Status: Active FR Status: NC	1105 HOPKINS ST No closure report received letter sent R: No closure report received letter sent	19	128
UNION TERMINAL FR Status: Active FR Status: NCR: N Facility Status: Active FR Status: NC	1301 WESTERN AVE No closure report received letter sent R: No closure report received letter sent	19	130
FOX MEYER CORP. FR Status: Inactive FR Status: NFA: Facility Status: Inactive FR Status: N		20	130
OFFENBERGER SERV STA FR Status: Inactive FR Status: NFA: Facility Status: Inactive FR Status: N		20	136
GEO. E. FERN CO. FR Status: Inactive FR Status: NFA: Facility Status: Inactive FR Status: N		20	139
GRANT & KIRBY BLDG FR Status: Inactive FR Status: NFA: Facility Status: Inactive FR Status: N		20	139
CITYRAMA II FR Status: Inactive FR Status: NFA: Facility Status: Inactive FR Status: N		21	140

Site	Address	Map ID	Page
FORMER STANDARD OIL FR Status: Inactive FR Status: NFA: No Facility Status: Inactive FR Status: NFA:		21	141
INTERSTATE BRANDS CORP.  FR Status: Inactive FR Status: NFA: No FR Status: Inactive FR Status: NFA: No FR Status: Inactive FR Status: NFA: No FR Status: NFA: NFA: NFA: NFA: NFA: NFA: NFA: NFA	Further Action <i>Map Findings section</i> No Further Action No Further Action	21	141
CHEVRON STATION 123495 * FR Status: Inactive FR Status: NFA: No FR Status: Inactive FR Status: NFA: No Facility Status: Inactive FR Status: NFA: Facility Status: Inactive FR Status: NFA:	Further Action No Further Action	22	145
SUNOCO #0043-9208 FR Status: Active FR Status: TR2: Tier 2 FR Status: Active FR Status: DIS: a release Facility Status: Active FR Status: TR2: Tier Facility Status: Active FR Status: DIS: a release FR	er 2	22	148
FORMER VICTORIA STATION FR Status: Inactive FR Status: NFA: No Facility Status: Inactive FR Status: NFA:		22	150
ADP, INC. FR Status: Inactive FR Status: NFA: No FR Status: Inactive FR Status: NFA: No Facility Status: Inactive FR Status: NFA: Facility Status: Inactive FR Status: NFA:	Further Action No Further Action	23	160
CINCINNATI ECONOMIC DEVELOPMEN FR Status: Inactive FR Status: NFA: No Facility Status: Inactive FR Status: NFA:		23	161
THIRD STREET ENTERPRISES INC. FR Status: Inactive FR Status: NFA: No Facility Status: Inactive FR Status: NFA:		25	164
DAYTON HYDRAULIC CO. FR Status: Inactive FR Status: NFA: No Facility Status: Inactive FR Status: NFA:		25	168
CROSSET CO., INC. FR Status: Active FR Status: SUS: a sus Facility Status: Active FR Status: SUS: a		25	169
CINCINNATI PUBLIC WORKS FR Status: Inactive FR Status: NFA: No Facility Status: Inactive FR Status: NFA:		25	172
SANITATION FR Status: Inactive FR Status: NFA: No Facility Status: Inactive FR Status: NFA:		25	177
CITY OF CINCINNATI FR Status: Inactive FR Status: NFA: No F Facility Status: Inactive FR Status: NFA:		25	177
DAVID WRIGHT FR Status: Inactive FR Status: NFA: No F Facility Status: Inactive FR Status: NFA:		25	179

Site	Address	Map ID	Page
WCPO-TV FR Status: Inactive FR Status: NFA: No F Facility Status: Inactive FR Status: NFA:		25	184
INTERSTATE BRANDS CORP. FR Status: Active FR Status: NFA: No Fu Facility Status: Active FR Status: NFA: N		26	186
UNITED PARCEL SERVICE  FR Status: Inactive FR Status: NFA: No F FR Status: Inactive FR Status: NFA: No F Facility Status: Inactive FR Status: NFA: Facility Status: Inactive FR Status: NFA:	Further Action No Further Action	27	190
UNITED PARCEL SERVICE FR Status: Inactive FR Status: NFA: No FR Status: Inactive FR Status: NFA: No FR Status: Inactive FR Status: NFA: No Facility Status: Inactive FR Status: NFA: Facility Status: Inactive FR Status: NFA: *Additional key fields are available in the Inactive FR Status: NFA:	Further Action Map Findings section No Further Action No Further Action	28	198
CINERGY FIELD FR Status: Inactive FR Status: NFA: No Facility Status: Inactive FR Status: NFA:		29	198
OHIO RIVER CO FR Status: Inactive FR Status: NFA: No F Facility Status: Inactive FR Status: NFA:		32	211

OH UNREG LTANKS: A suspected or confirmed release of petroleum from a non-regulated UST.

A review of the OH UNREG LTANKS list, as provided by EDR, and dated 08/25/1999 has revealed that there is 1 OH UNREG LTANKS site within the searched area.

Site	Address	Map ID	Page
OLD GREYHOUND GARAGE (UST 6) Facility Status: RPT	1130 KENNER ST (E OF GA	18	115

KY SB193: The inventory indicates facilities that have performed permanent closure activities at a regulated underground storage tank facility and have known soil and/or groundwater contamination.

A review of the KY SB193 list, as provided by EDR, has revealed that there are 4 KY SB193 sites within the searched area.

ress Map	ID Page
ESCENT 34	212
1TH ST 36	234
XIE HIGHWAY 42	290
XIE HWY 42	306
1	ESCENT 34 .TH ST 36 XIE HIGHWAY 42

OH UST: The Underground Storage Tank database contains registered USTs. USTs are regulated under Subtitle I of the Resource Conservation and Recovery Act (RCRA). The data come from the Department of Commerce Division of State Fire Marshal's Facility File.

A review of the OH UST list, as provided by EDR, and dated 09/17/2009 has revealed that there are 47 OH UST sites within the searched area.

Site	Address	Map ID	Page
KLUENER FOOD DISTRIBUTING CO I	2842 MASSACHUSETTS AVE	1	3
CINCINNATI ABRASIVES	1068 MARSHALL AVE	2	8
GRIMMES AUTO SERV	2760 CENTRAL PKWY	3	8
BJ ROWEKAMPS	2624 COLERAIN AVE	4	11
SPRING GROVE AVE TRUST	2530 SPRING GROVE AVE	5	25
THE ANDREW JERGENS CO.	2535 SPRING GROVE AVE	5	29
HARRISON TERMINAL	1220 HARRISON AVE	8	49
SUNSET JANITORIAL SUPPLY CO	1151 HARRISON AVE	10	51
GOLD METAL PRODUCTS	1901 DALTON AVE	11	52
MOELLERING INDUSTRIES	1213 YORK ST	11	55
METRO S.O.R.T.A.	1401 BANK ST	11	<i>65</i>
BP OIL CO. #28352	2139 SPRING GROVE AVE	11	73
PARSEC, INC.	2149 WESTERN AVE	11	78
CSX INTERMODAL	2149 WESTERN AVE	11	79
YOUNG & BERTKE	2118 WINCHELL AVE	12	86
AMERITECH L10076	1036 W LIBERTY ST	16	104
CINCINNATI ENQUIRER	1531 WESTERN AVE	17	107
GREYHOUND LINES, INC. #2506	1130 KENNER ST	18	112
SITE OIL CO. OF MISSOURI #82	1205 WESTERN AVE	19	122
BUDGET RENT A CAR	1017 HOPKINS ST	19	126
BRIGHTON SPRING SERVICE	1045 HOPKINS ST	19	127
BRINKS INCORPORATED	1105 HOPKINS ST	19	128
UNION TERMINAL	1301 WESTERN AVE	19	129
FOX MEYER CORP.	925 FREEMAN AVE	20	132
KEY GMC TRUCK SALES	1001 GEST ST	20	133
OFFENBERGER SERV STA	1000 GEST ST	20	136
GEO. E. FERN CO.	1100 GEST ST	20	137
GRANT & KIRBY BLDG	1105 GEST ST	20	140
FORMER STANDARD OIL	906 MOUND ST	21	140
INTERSTATE BRANDS CORP.	640 RICHMOND ST	21	141
CHEVRON STATION 123495 *	811 W 8TH AND LINN	22	145
SUNOCO #0043-9208	901 W 8TH ST	22	148
FORMER VICTORIA STATION	939 W 8TH ST	22	151
DESMOND PONTIAC	950 W 8TH	22	154
ADP, INC.	500 W 7TH ST	23	160
CINCINNATI ECONOMIC DEVELOPMEN	325 W 7TH ST	23	162
THIRD STREET ENTERPRISES INC.	514 W 3RD ST	25	165
ARTEMUS REGIONAL TRANSPORT	512 W 3RD	25	167
CROSSET CO., INC.	205 CENTRAL AVE	25	168
CITY OF CINCINNATI SANITATION	300 PLUM ST 351 JOHN ST	25 25	172 176
CITY OF CINCINNATI	400 JOHN ST	25 25	178
DAVID WRIGHT WCPO-TV	311 ELM ST 500 CENTRAL AVE	25 25	178 185
INTERSTATE BRANDS CORP.	747 WEST 5TH ST	25 <b>26</b>	186
UNITED PARCEL SERVICE	500 GEST STREET	26 27	190
OHIO RIVER CO	725 MEHRING WAY	32	211
OTHO MIVER OO	7 ZO MILI IMINO WANT	32	411

KY UST: The Underground Storage Tank database contains registered USTs. USTs are regulated under Subtitle I of the Resource Conservation and Recovery Act (RCRA). The data come from the Department of Environmental Protection's Owner/Facility Report of All Tanks Regardless of Status list.

A review of the KY UST list, as provided by EDR, and dated 09/17/2009 has revealed that there are 21 KY UST sites within the searched area.

Site	Address	Map ID	Page
RAYMOND L & HILDA E HARDEBECK	204 CRESCENT	34	213
RUSK HEATING & AIR COND INC	666 W 3RD ST	35	216
JOHNSON OIL CO INC	670 W 3RD ST	35	217
ROAD RANGER	610 W 5TH ST	36	221
610 WEST 4TH COVINGTON LLC	610 W 4TH ST	<i>36</i>	227
SPEEDWAY SUPERAMERICA LLC 9541	613 W 4TH ST	36	234
RIDGEVIEW LINCOLN MERCURY, INC	633 W. THIRD STREET	36	244
BP OIL 24334 BORON	598 W 3RD ST	36	248
RIVER CENTRAL MOTORS, INC.	670 W FOURTH ST	37	255
STOP N GO	542 W 12TH ST	39	262
SHIPMAN INDUSTRIES INC	530 RIEDLIN AVE	39	266
US 25 - KENTON CO	PIKE ST UNDER I 75 BRID	39	267
MARSHALL DODGE INC	540 & 542 PIKE ST	39	269
MARSHALL DODGE, INC. +++	555 PIKE STREET	39	271
EXPRESS TIRE & AUTO SERVICE	500 PIKE ST	39	274
FORT WRIGHT MARATHON	1820 DIXIE HWY	41	280
AMERISTOP EXPRESS #812	1804 DIXIE HIGHWAY	41	284
DIXIE HWY - KENTON CO	KYLES LN & DIXIE HWY	41	288
CHEVRON 0048811	1849 DIXIE HWY	42	291
SPEEDWAY SUPERAMERICA LLC 9521	1845 DIXIE HWY	42	302
HIGHLAND CEMETERY	2167 DIXIE HWY	43	307

OH ARCHIVE UST: Underground storage tank records that have been removed from the Underground Storage Tank database.

A review of the OH ARCHIVE UST list, as provided by EDR, and dated 09/17/2009 has revealed that there are 2 OH ARCHIVE UST sites within the searched area.

Site	Address	Map ID	Page
AMERITECH L10076	1036 W LIBERTY ST	16	105
THE CINCINNATI ENQUIRER	1531 WESTERN AVE	17	108

OH SPILLS: The Spills Database comes from the Ohio EPA.

A review of the OH SPILLS list, as provided by EDR, and dated 11/16/2009 has revealed that there are 37 OH SPILLS sites within the searched area.

Site	Address	Map ID	Page
KLUENER FOOD DISTRIBUTING CO I	2842 MASSACHUSETTS AVE	1	4
UNKNOWN	MASSACHUSETTS / HEYWOOD	4	14
KAO BRANDS CO	2535 SPRING GROVE AVE	5	27
ANDREW JERGNS CO	2535 SPRINGGROVE AVE	5	28
KAO BRANDS CO	2535 SPRING GROVE AVE	5	30
UNK	2501 W MCMICKEN	6	40

Site	Address	Map ID	Page
COLLINS	1220 HARRISON AVE	8	46
HARRISON TERMINAL *	1220 HARRISON AVE	8	46
UNK	2230 BUCK ST	8	50
UNK	606 KLOTTER ST	9	50
QUEEN CITY METRO BUS CO	1401 BANK ST @ BUS STAT	11	61
CSX TRANSPORTATION	BANKS ST / SPRING GRO	11	62
SOUTHWEST OHIO REGIONAL TRANSI	1401 BANK ST	11	62
UNK	ST BERNARD-SPRING GROVE	11	72
CSX	2149 WESTERN AVE	11	81
ARISTECH CHEMICA CORP	2154 WINCHELL ST	12	97
BOC GASSES	WELDCO AT 1151 FINDLAY	14	102
DUKE ENERGY PF	FINDLAY / DALTON	14	103
BRINKS INC	1105 HOPKINS ST	19	129
FOXMEYER	925 FREEMAN AVE. / GE	20	130
PITT OHIO EXPRESS	FREEMAN / GEST ST	20	133
MSD	1066 GEST ST	20	137
MARTEN TRANSPORT PF	911 W 8TH ST	22	150
CENTRAL INSULATION SYSTEMS	628 CENTRAL PKWY	23	157
EXECUTIVE STRUCTORS	222 CENTRAL PARKWAY	25	167
RUMPKE WASTE INC	205 CENTRAL AVE PARKING	25	168
TERMINEX	318 W 3RD ST	25	169
MSD	3RD ST / PLUM ST	25	172
CINERGY	312 PLUM ST	25	174
INTERSTATE BRANDS	747 W 5TH ST	26	185
BUTTERNUT BREAD CO	747 W FIFTH ST	26	188
UNK	750 W THIRD ST (NEAR)	28	197
CINERGY FIELD	201 PETE ROSE WAY	29	198
VALLEY ASHPALT	612 W MEHRING WAY	30	203
VALEY ASPHALT	610 AUGUSTA	30	203
UNK	700 WEST PETE ROSE WAY	30	204
CINCINNATI COMMERCIAL WAREHOUS	49 CENTRAL AVE	31	207

OH VCP: Ohio EPA, Voluntary Action Program Sites.

A review of the OH VCP list, as provided by EDR, and dated 11/16/2009 has revealed that there is 1 OH VCP site within the searched area.

Site	Address	Map ID	Page
CSXT CINCINNATI BUCK ST	2261 BUCK ST	7	44

KY DRYCLEANERS: A listing of drycleaner facility locations.

A review of the KY DRYCLEANERS list, as provided by EDR, and dated 10/07/2009 has revealed that there are 2 KY DRYCLEANERS sites within the searched area.

Site	Address	Map ID	Page
A F RIEDINGER & SONS	502 W 12TH ST	39	265
SWIFT CLEANERS	2194 DIXIE HWY	43	306

OH BROWNFIELDS: A statewide brownfields inventory. A brownfield is an abandoned, idled or under-used industrial or commercial property where expansion or redevelopment is complicated by known or potential releases of hazardous substances and/or petroleum.

A review of the OH BROWNFIELDS list, as provided by EDR, and dated 10/06/2009 has revealed that there is 1 OH BROWNFIELDS site within the searched area.

Site	Address	Map ID	Page
HARRISON TERMINAL BUILDING, FO	1220 HARRISON AVENUE	8	45

KY AIRS: A listing of permitted Airs facilities.

A review of the KY AIRS list, as provided by EDR, and dated 09/30/2009 has revealed that there are 10 KY AIRS sites within the searched area.

Site	Address	Map ID	Page
JOHNSON OIL CO INC	670 W 3RD ST	35	217
610 WEST 4TH COVINGTON LLC	610 W 4TH ST	36	227
SPEEDWAY SUPERAMERICA LLC 9541	613 W 4TH ST	36	234
RIVER CENTRAL MOTORS, INC.	670 W FOURTH ST	37	255
A F RIEDINGER & SONS	502 W 12TH ST	39	265
ROGER KUCHLE GARAGE INC	1817 DIXIE HWY	41	279
FORT WRIGHT MARATHON	1820 DIXIE HWY	41	280
AMERISTOP EXPRESS #812	1804 DIXIE HIGHWAY	41	284
SPEEDWAY SUPERAMERICA LLC 9521	1845 DIXIE HWY	42	302
SWIFT CLEANERS	2194 DIXIE HWY	43	306

OH USD: Urban Setting Designation Sites.

A review of the OH USD list, as provided by EDR, and dated 11/16/2009 has revealed that there is 1 OH USD site within the searched area.

Site	Address	Map ID	Page
CSXT CINCINNATI BUCK ST	2261 BUCK ST	7	44

KY PSTEAF: The Underground Storage Tank Branch (USTB) has ranked all PSTEAF reimbursable facilities requiring corrective action, in accordance with 401 KAR 42:290. Directive letters will be issued on the basis of facility ranking and available PSTEAF funding in sequential order as ranked. For example, Rank 2 facilities will be issued directives before Rank 3 facilities.

A review of the KY PSTEAF list, as provided by EDR, has revealed that there are 2 KY PSTEAF sites within the searched area.

Site	Address	Map ID	Page
RAYMOND L & HILDA E HARDEBECK	204 CRESCENT	34	213
SPEEDWAY SUPERAMERICA LLC 9521	1845 DIXIE HWY	42	302

#### **EDR PROPRIETARY RECORDS**

Manufactured Gas Plants: The EDR Proprietary Manufactured Gas Plant Database includes records of coal gas plants (manufactured gas plants) compiled by EDR's researchers. Manufactured gas sites were used in the United States from the 1800's to 1950's to produce a gas that could be distributed and used as fuel. These plants used whale oil, rosin, coal, or a mixture of coal, oil, and water that also produced a significant amount of waste. Many of the byproducts of the gas production, such as coal tar (oily waste containing volatile and non-volatile chemicals), sludges, oils and other compounds are potentially hazardous to human health and the environment. The byproduct from this process was frequently disposed of directly at the plant site and can remain or spread slowly, serving as a continuous source of soil and groundwater contamination.

A review of the Manufactured Gas Plants list, as provided by EDR, has revealed that there are 2 Manufactured Gas Plants sites within the searched area.

Site	Address	Map ID	Page
THE CINCINNATI GASLIGHT AND CO	MEHRING WAY	33	211
THE CINCINNATI GASLIGHT AND CO	W. PETE ROSE WAY/W 2ND	37	254





Chempak



Harrison Terminal Property (area to be impacted)



Harrison Terminal Property



Harrison Terminal Property (view from Buck Street)



JD's Bar and Grill



Property To Be Impacted Along McMicken



Residential Structures Along Central Parkway (rear view, to be impacted)



Residential Structures Along McMicken



Spring Grove Avenue Facing North



Spring Grove Sheet Metal



View from McMicken Facing North



Typical Residential Structure In Project Area (to be impacted)