






#### **Brent Spence Bridge Corridor** (Looking North from Kentucky)







# **Brent Spence Bridge Corridor** (Looking Northeast from Kentucky – Cable Stayed Option)











# **Brent Spence Bridge Corridor** (Looking Northeast from Kentucky – Cable Stayed Option)











### **Brent Spence Bridge Corridor** (Looking Northeast from Kentucky – Arch Bridge Option)













#### **Brent Spence Bridge Corridor** (Looking Northeast from Kentucky – Arch Bridge Option)


















#### **Brent Spence Bridge Corridor** (Looking Northwest from Kentucky)







## **Brent Spence Bridge Corridor** (Looking Southeast from Ohio – Cable Stayed Option)











### **Brent Spence Bridge Corridor** (Looking Southeast from Ohio – Arch Bridge Option)















#### Brent Spence Bridge Corridor - Kentucky (Looking Southeast)









## Kyles Lane Overpass (Looking South)









## Kyles Lane Overpass (Looking South)









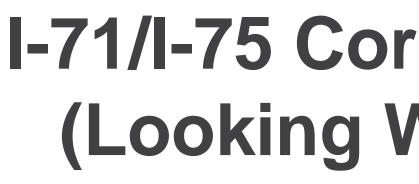


# Goebel Park (Looking North) - Kentucky











#### I-71/I-75 Corridor Without Noise Walls – Kentucky (Looking West from Goebel Park Clock Tower)









## I-71/I-75 Corridor With Noise Walls – Kentucky (Looking West from Goebel Park Clock Tower)












#### I-71/I-75 Corridor With Noise Walls – Kentucky (Looking West from Goebel Park Clock Tower)
















#### **Crescent Avenue With Noise Wall - Kentucky** (Looking South)











#### **Crescent Avenue With Noise Wall - Kentucky** (Looking South)











### **Crescent Avenue With Noise Wall - Kentucky** (Looking North)









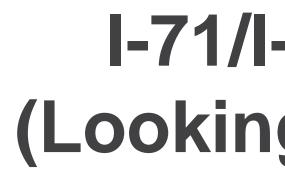


#### **Crescent Avenue With Noise Wall - Kentucky** (Looking North)











#### I-71/I-75 With Noise Wall - Kentucky (Looking Northeast Toward Goebel Park)







#### I-71/I-75 With Noise Wall - Kentucky (Looking Southwest Toward Lewisburg)









# (Looking North Near St. Elizabeth Hospital)







# Firefighters Memorial (Looking Southwest) - Ohio









# **Firefighters Memorial with Potential Future Development** (Looking Southwest) - Ohio















































# Ezzard Charles Drive (Looking West) - Ohio











# Ezzard Charles Drive (Looking West) - Ohio











# Findlay Street (Looking West) - Ohio



