




#### **Brent Spence Bridge Corridor** (Looking North from Kentucky)







# **Brent Spence Bridge Corridor** (Looking Northeast from Kentucky – Cable Stayed Option)











# **Brent Spence Bridge Corridor** (Looking Northeast from Kentucky – Arch Bridge Option)


















#### **Brent Spence Bridge Corridor** (Looking Northwest from Kentucky)







# **Brent Spence Bridge Corridor** (Looking Southeast from Ohio – Cable Stayed Option)











# **Brent Spence Bridge Corridor** (Looking Southeast from Ohio – Arch Bridge Option)















#### Brent Spence Bridge Corridor - Kentucky (Looking Southeast)











# Pike Street With Noise Walls (Looking Northwest) - Kentucky













# Pike Street Without Noise Wall (Looking West) - Kentucky















# Pike Street With Noise Wall (Looking West) - Kentucky













# Pike Street Without Noise Wall (Looking East) - Kentucky













# Pike Street With Noise Wall (Looking East) - Kentucky














# Goebel Park (Looking North) - Kentucky







# I-71/I-75 Corridor Without Noise Walls – Kentucky (Looking West from Goebel Park Clock Tower)












# I-71/I-75 Corridor With Noise Walls – Kentucky (Looking West from Goebel Park Clock Tower)
















#### **Crescent Avenue Without Noise Wall - Kentucky** (Looking South)













#### **Crescent Avenue With Noise Wall - Kentucky** (Looking South)











#### **Crescent Avenue Without Noise Wall - Kentucky** (Looking North)













# **Crescent Avenue With Noise Wall - Kentucky** (Looking North)











**BRENT SPENCE** BRIDGE CORRIDOR

# Firefighters Memorial (Looking Southwest) - Ohio









#### BRENT SPENCE BRIDGE CORRIDOR

#### Brent Spence Bridge Corridor - Ohio (Looking North Near Ezzard Charles Drive)











# Ezzard Charles Drive (Looking West) - Ohio











# Findlay Street (Looking West) - Ohio



